











Regional Transportation
Demand Management (TDM)
Strategic Action Plan
2023



Southwestern Pennsylvania Commission 2023

Officers

Chair: Leslie Osche Vice-Chair: Pat Fabian

Secretary-Treasurer: Vincent Vicites

Allegheny County

Rich Fitzgerald Lynn Heckman Clifford Levine Robert J. Macey Jennifer Beer

Fayette County

Vince Vicites Scott Dunn Dave Lohr Robert Lesnick Fred Junko

Washington County

Diana Irey-Vaughan Larry Maggi Nick Sherman John Timney Robert Griffin

Governor's Office

Patrick Joyal

Federal Highway Administration*

Alicia Nolan Division Administrator

U. S. Economic Development Administration* Appointment Pending

Armstrong County Don

Myers Pat Fabian Jason Renshaw Darin Alviano Kelli Wingard

Greene County

Mike Belding Blair Zimmerman Betsy McClure Jeffrey A. Marshall Rich Cleveland

Westmoreland County

Sean Kertes Gina Cerilli Thrasher **Douglas Chew** Robert Regola III Tom Ceraso

Pennsylvania Department of Community & Economic Development

Johnna A. Pro

Federal Transit Administration* (Region III) Theresa Garcia-Crew

Beaver County

Tony Amadio Jack Manning Daniel Camp, III Kelly Gray Charles Jones

Indiana County

Mike Keith Robin Gorman Sherene Hess Byron Stauffer Mark Hilliard

City of Pittsburgh

Ed Gainey Rev. Ricky Burgess Scott Bricker Aurora Sharrard Mavis Rainey

Pittsburgh Regional Transit (one vote)

Katharine Kelleman Ed Typanski

U.S. Environmental **Protection Agency*** (Regional III) Laura Mohollen

Butler County

Leslie Osche Kim Geyer Kevin Boozel Mark Gordon **Amber Davis**

Lawrence County

Loretta Spielvogel **Daniel Vogler Brad Berlin** Amy McKinney

Pennsylvania Department of Transportation (two votes)

Larry S. Shifflet Kevin McCullough Brian Allen Cheryl Moon-Sirianni William Kovach

Transit Operators Committee Sheila Gombita

Federal Aviation Administration Appointment Pending

The preparation of this publication was financed in part through grants from the United States Department of Transportation's Federal Highway Administration and Federal Transit Administration; the U.S. Department of Commerce; the Appalachian Regional Commission; the Commonwealth of Pennsylvania; the Department of Transportation of the Commonwealth of Pennsylvania; and, the counties of Allegheny, Armstrong, Beaver, Butler, Fayette, Greene, Indiana, Lawrence, Washington, Westmoreland, and the City of Pittsburgh. The views and opinions of the authors or agency expressed herein do not necessarily state or reflect those of these agencies.

^{*}Nonvoting Members

This document is available in alternate formats upon request. SPC will provide translation and interpretation services upon request at no charge. Please call SPC at (412) 391-5590 for more information.

Italiano

Questo documento è disponibile in formati alternativi su richiesta. SPC fornirà servizi di traduzione e interpretazione su richiesta senza alcun costo. Per piacere, chiami SPC al numero (412) 391-5590 per maggiori informazioni. Espanol

El presente documento está disponible en formatos alternativos bajo solicitud. SPC ofrece servicios de traducción e interpretación gratis bajo solicitud. Comuníquese con SPC al (412) 391-5590 para obtener más información. 中文

本文件可根據要求以其他格式提供。 SPC將根據要求提供免費筆譯和口譯服務。詳情 請致電(412)391-5590與SPC聯系。

Nepali:

यो फाराम अनुरोध गरिएमा वैकल्पिक ढाँचाहरूमा उपलब्ध छन्। अनुरोध गरेमा बिना शुल्क SPC ले अनुवादन र दोभाषे सेवा उपलब्ध गराउँछ। थप जानकारीको लागि SPC (412) 391-5590 मा फोन गर्नुहोस।

Gujarati:

આ દસ્તાવેજ વિનંતી પર વૈકલ્પિક ફોર્મેટ્સમાં ઉપલબ્ધ હોય છે. SPC કોઈપણ શુલ્ક લીધા વિના વિનંતી પર અનુવાદ અને અર્થઘટન સેવાઓ પૂરી પાડશે. વધુ માહિતી માટે કૃપા કરી (412) 391-5590 પર SPCને કૉલ કરો. Oriya:

ଏହି ଡକ୍ୟୁମଣେ୍ଟର ଅନୁରେ।ଧର େବକୈଳ୍ପିକ ଫର୍ମାଟର ଉପଲବ୍ଧ। କୌଣସି ଚାର୍ଜ୍ ଛଡ଼ା ଏସପିସି ଅନୁବାଦ ଏବଂ ବ୍ୟାଖ୍ୟା ସବୋ ପ୍ରଦାନ କରିବ। ଦ୍ୟାକରି ଅଧିକ ସୂଚନା ପାଇଁ ଏସପିସି (412) 391-5590 ର େକଲ୍ କରନ୍ତୁ।

Punjabi:

ਇਹ ਦਸਤਾਵੇਜ਼ ਬੇਨਤੀ ਕਰਨ 'ਤੇ ਵਿਕਲਪਕ ਰੂਪਾਂ ਵਿੱਚ ਉਪਲਬਧ ਹੈ। SPC ਬਿਨਾਂ ਕਿਸੇ ਖਰਚ 'ਤੇ ਬੇਨਤੀ 'ਤੇ ਅਨਵਾਦ ਅਤੇ ਦਭਾਸ਼ੀਆ ਸੇਵਾਵਾਂ ਪ੍ਰਦਾਨ ਕਰੇਗਾ। ਵਧੇਰੇ ਜਾਣਕਾਰੀ ਲਈ ਕਿਰਪਾ ਕਰਕੇ SPC ਨੂੰ (412) 391-5590 'ਤੇ ਕਾਲ ਕਰੋ।

Sinhalese:

ඉල්ලීම මත මෙම ලේඛනය විකල්ප ආකෘතිවලින් ලබාගත හැකිය.

SPC විසින් කිසිදු ගාස්තුවක් අය කිරීමකින් තොරව භාෂා පරිවර්තන හා භාෂණ පරිවර්තන සේවාවන් සපයනු ඇත.

කරුණාකර වැඩි දුර විස්තර සඳහා (412) 391-5590 ඔස්සේ SPC අමතන්න.

Marathi:

हा दस्तऐवज विनंतीनुसार पर्यायी स्वरूपांमध्ये उपलब्ध आहे. विनंतीनुसार SPC भाषांतर आणि अर्थविवरण सेवा विनामूल्य प्रदान करेल. अधिक माहितीसाठी कृपया SPC ला (412) 391-5590 येथे कॉल करा.

Bengali:

অন্র∙োধ জানাল েএই ডক্মনেটটি অন্যান্য ফরম্যাটওে পাওয়া যায়। অনরণেধ জানাল SPC কণেনও চারজ ছাড়াই অনুবাদ এবং ব্যাখ্যা করার পর্ষিবো পরদান করব। আরও তথ্যরে জন্য অনুগ্রহ করে (412) 391-5590 নম্বরে SPC কে ফেনে করুন। Hindi:

यह दस्तावेज़ अनुरोध पर वैकल्पिक फॉरमेट में उपलब्ध है।

एस पी सी (SPC) अनुवाद और व्याख्या सेवाएं अनुरोध पर बिना शुल्क उपलब्ध कराएगी। कृपया अधिक जानकारी के लिए (412) 391-5590 पर एस पी सी (SPC) को कॉल करें।

Sindhi:

درخواست جي صورت ۾ هي دستاويز متبادل ٻولي ۾ درخواست جي صورت ۾ SPC ترجمي ۽ ترجماني جون مفت خدمتول فراهم كندي. مهرباني كري وذيك معلومات لاءِ -391 (412) 5590 تى SPC كى كال كريو.

یہ دستاویز درخواست کیے جانے پر متبادل اشکال میں دستیاب ہے۔ SPC درخواست کیے جانے پر ترجمہ اور ترجمانی کی خدمات مفت فراہم کرے گا۔ مزید معلومات کیلئے SPC کو 5590-391 (412) پر

The Southwestern Pennsylvania Commission (SPC) hereby gives public notice that it is the policy of the Commission to assure full compliance with Title VI of the Civil Rights Act of 1964, the Civil Rights Restoration Act of 1987, Executive Order 12898 on Environmental Justice, and related statutes and regulations in all programs and activities. Title VI and other related statutes require that no person in the United States of America shall, on the grounds of race, color, sex, national origin, age, or disability, be excluded from the participation in, be denied the benefits of, or be otherwise subjected to discrimination under any program or activity for which SPC receives federal financial assistance. Any person who believes they have been aggrieved by an unlawful discriminatory practice by SPC under Title VI has a right to file a formal complaint with the Commission. Any such complaint must be in writing and filed with SPC's Title VI Coordinator within one hundred eighty (180) days following the date of the alleged discriminatory occurrence. For more information, or to obtain a Title VI Discrimination Complaint Form, please see our website at: www.spcregion.org or call 412-391-5590.



Special thanks to the members of the Steering Committee and stakeholders who guided the development of this plan:

Steering Committee

- Airport Corridor Transportation Association
- Allegheny County Economic Development
- Butler County Department of Planning and Development
- City of Pittsburgh Department of Mobility and Infrastructure
- CommuteInfo, Southwestern Pennsylvania Commission
- Fayette County Planning, Zoning, and Community Development
- Federal Highway Administration-Pennsylvania Division
- Lawrence County Planning Department
- Oakland Transportation Management Association
- Pennsylvania Department of Transportation, Center for Program Development and Management
- Pennsylvania Department of Transportation, Engineering District 10-0
- Pennsylvania Department of Transportation, Engineering
- Pennsylvania Department of Transportation, Engineering District 12-0
- Pennsylvania Department of Transportation, Planning and Contract Management Division
- Pittsburgh Downtown Partnership
- Washington County Planning Commission
- Westmoreland County Department of Planning and Development

Additional Stakeholders

- Allegheny Conference on Community Development
- Allegheny County Health Department
- Alliance for Nonprofit Resources
- **BikePGH**
- Carnegie Mellon University
- City of Pittsburgh Department of City Planning
- City of Pittsburgh Nighttime Economy Coordinator
- **Duquesne Light Corporation**
- **Duquesne University**
- Enterprise
- FedEx
- Friends of the Riverfront
- Green Building Alliance
- Lark Enterprises
- Marshall Township
- Michael Baker
- Moon Township
- Oakland Planning & Development Corporation
- Penn State Extension
- Pittsburgh Community Reinvestment Group (PCRG)
- Pittsburghers for Public Transit
- Pittsburgh Regional Transit



- Presbyterian Senior Care Network
- Rand Pittsburgh
- RubyRide
- Smart Growth Partnership of Westmoreland County
- Sustainable Pittsburgh
- United Way of Southwestern Pennsylvania
- University of Pittsburgh
- University of Pittsburgh Medical Center
- Urban Redevelopment Authority of Pittsburgh
- Shaler Township Planning Commission
- Walnut Capital
- Westmoreland County Chamber of Commerce
- Westmoreland County Transit Authority

Led by:

Multimodal Planning Division, Southwestern Pennsylvania Commission

Prepared by:



ICF International 1725 "Eye" St., NW, Suite 1000 Washington, DC 20006

Brean Associates 5150 Penn Ave., No. 300 Pittsburgh, PA 15224

HeyDesignGuy LLC 225 Horse Shoe Dr. Clinton, PA 15026



TABLE OF CONTENTS

Executive Summary	xi
Plan Development Process	ix
Action Plan Vision, Goals, and Priorities	x
Implementation and Monitoring	xii
I. Introduction and Purpose	1
II. Plan Development Process	2
Existing Conditions Analysis	2
Best Practices Review	6
Stakeholder Engagement	7
IV. Action Plan Vision and Goals	9
V. Regional Strategic TDM Priorities & Actions	11
VI. Implementation and Monitoring	31
Integrating Demand Management in Planning and Project Development .	31
Performance Measurement	33
TABLES AND FIGURES	
Table 1: Summary of Recommended TDM Performance Measures for SPC Regional TDM Strategic Action Plan	41
Figure 1: Average Daily Vehicle Miles Traveled for Census Tracts in the SPC Regio	n3
Figure 2: Transportation to Work Mode Share in the SPC Region	3
Figure 3: TDM Plan Project Website	8
Figure 4: Stakeholders completing SMART worksheets at the Priority Setting Wor	kshop8
Figure 5: Map of urban core (blue), suburbs (green), and small cities and rural areas (yellow) in Southwestern Pennsylvania	11



EXECUTIVE SUMMARY

Transportation Demand Management (TDM) involves a wide array of cost-effective strategies to improve mobility and maximize traveler choices. While transportation plans often focus on the "supply" of transportation infrastructure, TDM focuses on the "demand" side, and understanding how travelers make decisions about their use of the transportation system. TDM focuses on expanding choices beyond driving alone, such as by using transit, ridesharing, walking, biking, telework, or other emerging travel options. It also aims to maximize opportunities to use alternative travel routes, change the time of travel, or combine trips in order to reduce time spent in traffic. TDM overall is about expanding travel choices to support regional goals related to improving transportation system operations and safety, enhancing environmental sustainability, and enhancing economic and community vitality, including access to jobs.

Southwestern Pennsylvania currently has a variety of successful TDM programs and activities. For instance, the regional CommuteInfo program provides information and resources to help employers and employees expand their travel options, and local transportation management associations (TMAs) support access for downtown Pittsburgh, Oakland, and the Airport corridor. However, there is a need to better integrate TDM into transportation planning and project development. Strengthening the integration of TDM into regional planning, project development, and system operations supports a great range of public benefits related to accessibility, mobility, system reliability, safety, economic development, quality of life, and cost-effective use of public funds. To this end, the Southwestern Pennsylvania Commission (SPC) has led the development of a Regional Transportation Demand Management Strategic Action Plan. This planning initiative facilitated collaboration between SPC, the Pennsylvania Department of Transportation (PennDOT), the Pennsylvania Division Office of the Federal Highway Administration (FHWA) and other TDM stakeholders in Southwestern Pennsylvania to create a regional transportation demand management planning framework.

The purpose of the Regional TDM Strategic Action Plan is to inform, support, and implement expansion of transportation options in the Southwestern Pennsylvania region. Building on the initial efforts of a FHWA TDM Workshop in 2017, this Action Plan guides the SPC and partners to bring TDM to the next level of implementation, coinciding with the adoption of the SPC's long range plan update Smart Moves for a Changing Region. The Action Plan defines an outcome-driven, performance-based regional approach for TDM strategies and for integrating those strategies into SPC's existing short and long-range planning efforts and programs.

Plan Development Process

This plan was developed by exploring existing conditions and needs, and opportunities within the region, guided by extensive stakeholder engagement. First, an existing conditions analysis inventoried TDM initiatives underway and modal travel patterns in Southwestern Pennsylvania. This analysis consisted of four primary activities: review of travel patterns; review of policies, plans, and programs; a stakeholder survey; and employer and program interviews. Concurrent with the research on existing regional conditions, a best practices review was conducted for integrating TDM into regional planning processes, as well as other examples of effective regional TDM Action Plans, based on national research and peer interviews with other metropolitan planning organizations (MPOs). Stakeholder engagement was accomplished through a TDM Steering Committee assembled to advise plan development, as well as through a project website and two stakeholder workshops for Visioning and Priority-Setting.



Action Plan Vision, Goals, and Priorities

Based upon the foundational ideas generated during the existing conditions analysis, best practices review, and stakeholder engagement, a clearly defined vision and set of goals for the TDM plan were developed.

TDM VISION AND DESIRED OUTCOMES



Improved health and safety



Reduced dependence on driving alone



Reduced time spent in traffic delays



Improved access to jobs



Increased access to a variety of affordable, effective travel choices

The Vision Statement for the Regional TDM **Strategic Action Plan is:**

All travelers across the Southwestern Pennsylvania region have access to, and are motivated to choose, healthy, sustainable, and effective travel options that reduce stress on the transportation network.



Equitable access to destinations for all population groups



Improved environmental conditions (reduced air pollution, greenhouse gases)



Enhanced community livability (walkable, bikable places)

Photo: Peter Fazekas





Goals and priorities are described below. Specific actions recommended for each priority are detailed in the body of the Plan.



GOAL: Enhance the Ease of Use, Connectivity, and Effectiveness of Transit and Shared Mobility Options as well as Bicycling and Walking.

Regional priorities include:

- Coordinate connections among transit providers
- Adopt new service models for transit and shared mobility services that can effectively increase their geographic coverage and frequency
- Reduce transit and high-occupancy vehicle (HOV) travel times in a cost-effective manner
- Improve access to, and quality of, transit hubs and stations
- Incentivize use of travel options and park and rides through discounts and rewards for transit, carpooling, walking, and biking
- Improve pedestrian and bicycle network connectivity, including connections to other modes
- Improve pedestrian and cyclist safety through enforcement, infrastructure, and technology



GOAL: Increase Employer Involvement to Improve Workforce Access to Jobs.

Regional priorities include:

- Establish cost-sharing arrangements between employers and transit
- Expand employer participation in supporting commuting options



GOAL: Increase Awareness of Travel Options and Services.

Regional priorities include:

- Develop resources for travelers to navigate regional options
- Improve signage for travel options and services

- Use marketing campaigns to increase awareness of travel options and services
- Provide school-based education about available travel option



GOAL: Promote Location-Efficient Development and Design.

Regional priorities include:

- Improve access to existing development
- Encourage residents to live in locations that reduce driving needs
- Modify policies and land use plans to promote smart growth, as well as zoning, subdivision, and development regulations to promote TDM-supportive site design
- Establish development incentive programs for transitoriented development and for incorporating TDM
- Manage the development of parking supply
- Facilitate private-sector investment in travel options and location-efficient development



GOAL: Target Opportunities Beyond Work Trips and to Address Non-Recurring Sources of Delay.

Regional priorities include:

- Encourage and educate travelers to reduce driving for diverse trip types
- Enhance transit services and tools to better serve non-work trips, including special events
- Integrate demand management strategies into construction and work zone management
- Integrate demand management into incident management and emergency management
- Manage transportation system impacts of freight and deliveries



IMPLEMENTATION AND MONITORING

For the SPC and partners to implement recommended actions to advance priorities and achieve regional goals, it is vital that demand management strategies be integrated into on-going planning and project development at the regional and local levels. Performance measurement is critical for monitoring the effectiveness of actions toward meeting regional goals and integrating performance considerations into decision making. These measures will help the SPC to track progress over time, make adjustments, and communicate results in terms that are meaningful.

Integrating Demand Management in Planning and Project Development

Integrating demand management into planning and project development underlies the implementation process. Short-term actions serve as next steps for implementing the Regional TDM Strategic Action Plan, as they provide a foundation for all other recommended goals, priorities, and actions. These next steps are listed below.

Integrating TDM into regional planning and policy

Establish a regional TDM Committee to advise the SPC Board, which includes representation from SPC, PennDOT, municipalities, educational institutions (including researchers), transit operators, transportation management associations (TMAs), parking operators, emergency responders, and more.

Potential activities of the TDM Committee include:

- Evaluate expansion of TMA models to other parts of the region without existing TMAs.
- Examine current and past TMA activities to expand reach of programs.
- Evaluate sources and responsibilities for updating TDM performance measures.
- Develop key TDM performance measures and ensure they are integrated with SPCs overall performance management program.
- Leverage PennDOT Connects to encourage local municipalities and citizen groups to participate in meetings at the grassroots level to address community needs.

Integrating TDM into local planning and project development

- Emphasize neighborhood-level TDM initiatives as the starting point for larger-scale programs.
- Support municipalities in using Safe Routes to Schools principles and implementation tools.
- Encourage and assist municipalities in implementing context sensitive street design.

Integrating TDM into transportation project selection and programming

Conduct an assessment of SPC Transportation Improvement Program (TIP) against TDM- supportive principles.



PERFORMANCE **MEASUREMENT**

Recommended performance measures are listed below and were developed through consideration of best practices, available data sources, and existing performance measures identified in the SPC's transportation planning and programming documents.



Awareness of travel options/CommuteInfo and TMAs



- Number of employers offering commuter benefits
- Travelers served by CommuteInfo services and TMAs
- Number of vanpools operating
- % of regional bus routes with real-time tracking
- Special events and work zone management




- Transit ridership (system-level or route-based)
- Non-single-occupant vehicle (non-SOV) mode share for work trips
- Non-SOV mode share for non-work trips
- Park & ride lot utilization
- Number of jobs within 1/2 mile of regional transit routes
- Number of households within 1/2 mile of regional transit routes



- Vehicle miles traveled (VMT) daily per capita (regional or sub-regional scale) or VMT reduced (program evaluation)
- Cost savings (program evaluation)
- Emissions reduced (program evaluation)
- Cost effectiveness (program evaluation)

Effective performance management requires accountability for 1) on-going tracking of performance measures, 2) sharing performance with stakeholders and the general public, and 3) linking observed changes in performance with planning and programming of TDM activities. To ensure that performance measurement provides meaningful insight on the impacts of TDM activities over time, SPC staff should be assigned responsibility for tracking key performance measures, most of which can be tracked on an annual or biennial basis in tandem with the SPC's overall performance management program.

A TDM Committee should provide guidance in reviewing the results, advising on communication, and assessing implications in terms of future program and funding priorities.





INTRODUCTION AND PURPOSE

Transportation demand management (TDM) is recognized as one of the most flexible and costeffective strategies for improving regional mobility. Evolving from traditional carpool and vanpool programs of the past, TDM now encompasses a growing inventory of innovations that increase travel choices. These choices include alternatives to driving alone, the time of travel, the route taken, and even whether to take a trip or instead telecommute, engage in e-commerce, chain trips, or receive services online (e.g. tele-medicine). Recent and emerging technologies have created a dynamic landscape for both public and private sector TDM implementation, including shared mobility options and use of real-time travel information to support more efficient and effective travel. This rapid change in the market creates both challenges and opportunities for public agencies to advance regional visions and goals for mobility while benefiting from emerging innovations. A significant challenge for advancing regional goals related to mobility is that in the past, TDM implementation has often been limited to stand- alone programs focused on commuting.

In contrast to stand-alone TDM programming, integrating TDM strategies into regional planning, project-level planning, and transportation systems management and operations (TSMO) maximizes community benefits and enhances performance. To achieve this, the Southwestern Pennsylvania Commission (SPC) has led the development of a regional TDM Strategic Action Plan. This planning initiative facilitated collaboration between SPC, the Pennsylvania Department of Transportation (PennDOT), the Pennsylvania Division Office of the Federal Highway Administration (FHWA), and other TDM stakeholders in Southwestern Pennsylvania to create a regional transportation demand management planning framework.

Southwestern Pennsylvania has a wide range of stakeholders that are already planning and implementing TDM actions at the regional and local scales, including, CommuteInfo, transportation management associations (TMAs), the Port Authority of Allegheny County, local governments, and PennDOT. These players have identified a significant list of regional goals and potential strategies that have the ability to benefit from TDM.

Linkage to Long Range Transportation Plan

The Regional TDM Strategic Action Plan supports the region's Long Range Transportation Plan, Smart Moves For a Changing Region (Smart Moves), which contains three major Goals of Connected Mobility, Resilient Communities, and Globally Competitive Economy. These Goals work toward advancing the Regional Vision:

A world-class, safe and well maintained, integrated transportation system that provides mobility for all, enables resilient communities, and supports a globally competitive economy.



The region-wide transportation network envisioned in Smart Moves provides an equitable range of travel options that meet universal expectations, while supporting the health, mobility, activity, and participation of individuals across their lifespan. A critical aspect of the envisioned network will be the continued and enhanced collaboration among the region's TDM partners from both the public and private sector. Smart Moves and its related implementation plans are to be used as a catalyst for collaboration that creates opportunity in the Southwestern Pennsylvania region.




TDM contributes to the plan's Vision, Goals and performance management framework by reducing single-occupant vehicles and promoting equitable mobility. SPC and its implementation partners are at a unique opportunity point for advancing TDM as a cost-effective approach to support the goals, strategies, and actions of the long-range plan.

Specifically, this Strategic TDM Action Plan advances the following Smart Moves Strategies:

- Integrate multiple forms of public/private transportation to provide increased mobility equitably for all users including those in underserved rural areas and disadvantaged populations.
- Employ holistic planning for mobility and accessibility when developing and prioritizing projects. Make transportation improvements fit community context and enhance local quality of life.
- Invest in strategies that adapt to and decelerate the impacts of climate change.
- Support and encourage transportation projects or programs that will contribute to attainment or maintenance of the national ambient air quality standards (NAAQS) for ozone, carbon monoxide (CO), and particulate matter (PM).
- Improve infrastructure efficiency through technology implementation in project development, design, construction, operation and maintenance.

The purpose of the Regional TDM Strategic Action Plan is to expand upon the Vision and Goals set forth in Smart Moves by developing TDM specific goals, priorities, actions, and an implementation approach that will optimize the benefits of TDM investments and activities across the region.





PLAN DEVELOPMENT **PROCESS**

The dynamic plan development process involved existing conditions analysis, best practices review, and stakeholder engagement to identify the priorities and actions for TDM planning and implementation in Southwestern Pennsylvania. The existing conditions analysis provided a foundation for the planning process by articulating an understanding of existing travel patterns, regional strengths, opportunities and challenges, employer and program perspectives, as well as stakeholder attitudes about local and regional TDM needs and priorities. Through national research and interviews with peer metropolitan planning organizations (MPOs), the best practices review affirmed the SPC's existing approach while identifying potential innovations to improve coordination and effectiveness of TDM initiatives. Based on the findings of the existing conditions analysis and best practices review, a broad set of TDM stakeholders guided the selection of vision concepts, goals, strategic priorities, and actions for the Regional TDM Strategic Action Plan. A large group of over 50 stakeholders provided input through workshops for visioning and priority setting, while a steering committee provided more targeted guidance and review of plan deliverables.

Existing Conditions Analysis 1.

To establish a foundational understanding of the TDM initiatives in Southwestern Pennsylvania, an analysis of existing conditions was conducted in four key focus areas, including a review of travel patterns; a review of plans, studies, and initiatives for regional strengths, opportunities, and challenges; employer and program interviews; and a stakeholder survey. The results of the analysis are summarized in this section.

Review of Travel Patterns 1.1

Review of travel patterns and forecasted socio- economic conditions provided a basis for understanding the mobility needs and opportunities for residents in the region. This section summarizes the data sources, methodology, and main findings for this portion of the existing conditions analysis.

Location of Jobs: Analysis of jobs locations¹ showed that in addition to Allegheny County (including Pittsburgh), jobs are clustered around major transportation corridors, including Route 119 in Fayette, Westmoreland, and Indiana Counties, Route 422 across the northeastern counties. Route 51 in Beaver County, and I-79 in Washington and Greene Counties.

Commuting Patterns: In the SPC region, the majority (79%) of workers commute within the same county and the largest group (46%) both live and work in Allegheny County. For those who work in a different county, the largest flows were observed from Westmoreland to Allegheny County (43,000 workers), followed by Washington, Butler, and Beaver Counties to Allegheny County.

Regional Growth Forecasts: Overall, growth in population (13%) and households (16%) is anticipated to outpace growth in jobs (13%), and household size is expected to decrease through 2040. Percentage growth in population and jobs through 2040 is expected to be highest in Washington County. None of the ten counties are forecasted to experience population or household decline, though jobs are forecasted to decline in Armstrong and Greene Counties.

¹ U.S Census Bureau. OnTheMap. Accessed at https://onthemap.ces.census.gov/



Average Weekday Vehicle Miles Traveled (VMT):

Analysis of average weekday vehicle miles traveled (VMT)2 was conducted at the census tract level and also aggregated to the county level. This analysis showed that the central areas in Pittsburgh have the lowest average daily vehicle miles traveled, while some of the suburban areas in Allegheny, Westmoreland, and Butler Counties have the highest figures. The average person miles and vehicle miles for Allegheny County were lower compared to the other counties of the region due to shorter trip lengths, as well as higher non-driving mode shares. Figure 1 below shows the average weekday VMT per capita at the census tract level in the 10-county SPC region, with an inset showing the center of the City of Pittsburgh.

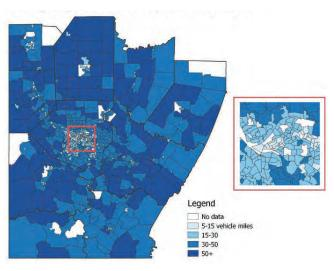


Figure 1: Average Daily Vehicle Miles Travelled for Census Tracts in the SPC Region (Source: 2017 BTS LATCH)

Mode Share: At the county level, drive alone commute mode shares range from 72.0% (Allegheny) to 84.6% (Butler). Compared to other outlying counties, Indiana has a relatively low drive alone mode share of 79.6% and a high walking mode share (5.2%) that even surpasses the rate of walking in Allegheny (4.2%). The mode share for the 10- county region is shown in Figure 2. In addition to the regional American Community Survey (ACS) data, the 2018 Make My Trip County Survey conducted by the Green Building Alliance provided more localized mode share data on commuters traveling to downtown Pittsburgh, Oakland, and other core neighborhoods. This survey showed much higher use of alternatives to driving alone, with over 40% using public transportation to downtown and 27% using public transportation to Oakland. Among Pittsburgh residents identifying their top three transportation modes, 15% identified biking and 28% identified walking.

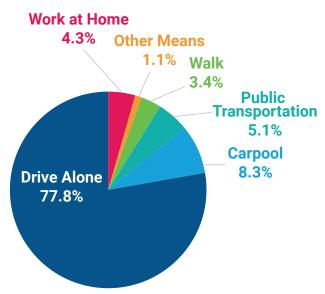


Figure 2: Transportation to Work Mode Share in the SPC Region. (Source: 2013-2017 American Community Survey)

² Bureau of Transportation Statistics. 2017. Local Area Transportation Characteristics Household (LATCH) Survey. Retrieved from https://www.bts.gov/ statistical-products/surveys/local-area-transportation-characteristics-households-latch-survey



Commute Times: Regionwide, just under 40% of commuters travel more than 30 minutes to work. In Allegheny County, 40.6% had commutes longer than 30 minutes and 9.8 % had commutes shorter than 10 minutes. Given the relatively short trip distances, this indicates that traffic congestion, higher use of transit, and higher density of traffic signals increase travel times in the region's most populated area Indiana County residents had the shortest commutes; about 21.3% of them had commutes below 10 minutes.

Congestion: In the SPC region for the year 2018, the delay measured was over 46 million person hours (18 person hours per capita) and 37 million vehicle-hours (15 vehicle hours per capita), including over one trillion dollars in cost. The congestion analysis used the Regional Integrated Transportation Information System (RITIS) platform and the National Performance Management Research Data Set (NPMRMDS) User Delay Cost Analysis Tool. While user delay does not provide a complete snapshot of transportation system performance, it can result in a loss of productivity, fuel wastage, and higher facility maintenance costs.



Dallas US-75 ICM with HOV lane and light rail (Source: FHWA).

1.2 Regional Strengths, Opportunities, and Challenges

In the SPC region, particularly in Allegheny County and the urban core of Pittsburgh, there are a variety of multimodal services, infrastructure, planning commitments, and development policies to support travelers in using alternative transportation with leadership from employers, government agencies, TMAs, nonprofits, and universities. However, this focus on the dense urban core results in a relative lack of engagement with TDM by stakeholders in outlying counties, which struggle with jobs-housing mismatch and lack of mobility options. The concept of mobility rather than demand management is a need that unifies the region, and advancing regional mobility motivates stakeholders in rural and suburban areas to engage.

The PennDOT Connects policy provides a framework for interagency coordination and for integrating TDM into the planning, project development, and delivery processes, however it is underutilized. At the regional level, counties share priorities of enhancing transit, supporting walking and biking, and several outlying counties support transit-oriented development, though there is a lack of commitment and reliable funding sources to advance these priorities. The CommuteInfo program provides core services and support, including employer and community outreach, Emergency Ride Home, ridematching, and vanpool subsidies. However, there are opportunities to improve the reach and effectiveness of these initiatives. Enhancing the CommuteInfo program into a regional umbrella program and one-stop shop for traveler information could attract more users and strengthen stakeholder engagement with TDM through the CommuteInfo Partners Forum.



1.3 Employer and Program Interviews

The research team conducted employer interviews representing locations across the 10-county region, with special focus on locations outside of Allegheny County to ensure inclusion of suburban and rural employers' perspectives. The research team also interviewed the Program Manager of CommuteInfo as well as a transit planning consultant for Heritage Community Initiatives Transportation, a nonprofit, fixed-route public transportation provider. The interviews covered employees' existing transportation and access needs, how the employer's leadership hears about these challenges, impacts to the employer's bottom line, commuter benefits offered, recent changes in employee transportation patterns, awareness of CommuteInfo, and interest in additional support with effectively getting employees to work. The following entities were interviewed:

- University Pittsburgh Medical Center (UMPC) (Regional)
- Westinghouse Electric Company (Cranberry, **Butler County**)
- Grocery Store Chain (Regional)
- FedEx Ground (Corporate HQ in Moon, Allegheny County, with field facilities in Westmoreland and **Butler Counties**)
- CommuteInfo
- Heritage Community Initiatives Transportation

As a younger demographic enters the workforce, employers noted the need to maintain a competitive working environment and are considering TDM- related initiatives to do this through flexible scheduling and teleworking. While use of transit is highest among younger workers, use of alternative transportation is starting to move up the leadership chain in the urban core. In suburban and rural areas where transit is less available, employers are seeking ways to minimize parking pressures and improve jobs access by partnering with rideshare programs like CommuteInfo to promote carpooling and vanpooling through preferred parking incentives and promoting the regional emergency ride home benefit. Some employers addressed alternative transportation for employees primarily through corporate sustainability initiatives, while

others were primarily concerned with recruiting and retaining workers to fill open positions. One employer noted the opportunity for the CommuteInfo program to integrate mobility options beyond carpooling and vanpooling as well as more online tools (such as a trip tracker) that employers could leverage.

1.4 Stakeholder Survey

The SPC administered a regional transportation demand management (TDM) survey to stakeholders. The purpose of the survey was to collect stakeholders' perspectives on TDM locally and regionally and thereby understand existing transportation conditions and initiatives, as well as ongoing efforts to influence transportation demand. The survey was programmed in Survey Monkey and the link was first distributed to TDM stakeholders in March 2019, then to a broader list of contacts in municipal planning departments in April.

The survey generated 117 responses and its questions addressed perceptions of demand management locally and regionally, challenges, strengths, opportunities, organizational efforts to impact TDM, awareness of TDM programs and outreach efforts (including CommuteInfo), prioritizing TDM strategies, and general feedback. Overall, the survey provided clarity on different needs between the City of Pittsburgh and Allegheny County versus other counties in the SPC region. The quality of TDM was generally viewed more favorable at the local level compared to the regional level. Notable challenges included long commute distances, prioritization of single occupancy vehicles, and limited transit service in outlying areas. TDM strategies ranked as highest priority by respondents were: 1) More incentives for transit, 2) Enhanced tools for travelers to see real-time information about travel options and conditions, and 3) Improvements to transit access and/or operations (e.g., transit signal priority, bus-only lanes to improve transit speeds and reliability). These findings informed the existing conditions analysis and the best practices review to develop goals and priorities for the Regional TDM Strategic Action Plan.



2. **Best Practices Review**

A review of national best practices was conducted to highlight effective strategies that have been applied in regions around the country through web-based research and peer interviews with three metropolitan planning organizations (MPOs) to provide in-depth insight about their regional TDM efforts. These MPOs included the Atlanta Regional Commission (ARC), the Denver Regional Council of Governments (DRCOG), and the Mid-American Regional Council (MARC).

2.1 **National Research**

The national research of best practices analyzed long-standing demand management strategies like carpooling and vanpooling, as well as new and emerging strategies such as advances in shared mobility options, integration of TDM within active transportation system management, and application of technology to support "Mobility on Demand". The research findings produced an extensive list of best practices for TDM, categorized into the following:

- Broadening the role of TDM beyond traffic management
- · Targeting demand management strategies to specific populations
- Making connections to land use and parking
- Integrating TDM in regional planning and processes
- Corridor-focused initiatives and integrated corridor management (ICM)
- Integrating TDM into ongoing system management and operations
- Transportation improvements and technology applications
- Marketing, outreach, and incentives
- Accelerating TDM strategy implementation through pilot projects and partnerships with private sector mobility service providers

The national review found that best practices for TDM strategies have increasingly expanded beyond the traditional focus on commuter traffic management during peak periods. TDM strategies now include more travel markets, such as special events, weekend recreational trips, highway work zones, and freight, as well as the impacts of non-recurring events and sources of delay beyond day-to- day travel conditions. Further, alternative modes have expanded beyond more traditional carpools and vanpools to focus on emerging shared mobility options and strategies to make transit more appealing to users, such as fare integration, signal priority to increase reliability and speed, and options for first mile and last mile connections.

Many agencies identified in the review acknowledged the need for policy changes to support successful implementation of TDM strategies, such as development requirements influencing land use and parking, as well as pricing policies for parking, commuter benefits, and to manage congestion. Many MPOs recognized the need to integrate TDM into regional plans and processes in order to prioritize TDM strategies and make policy changes needed to achieve travel demand and traffic management goals. Utilizing emerging and advancing technologies to improve active demand management, such as dynamic ridesharing, dynamic pricing, fare reduction, and predictive and real time traveler information was a growing best practice that effectively mitigates congestion before travelers make decisions (demand management) and once travelers are on their way (traffic management).



2.2 Metropolitan Planning Organization (MPO) Peer Interviews

Peer interviews were conducted with three MPOs to understand best practices for regional TDM partnership models, products and services, and performance measurement. These MPOs include the Atlanta Regional Commission (ARC), the Denver Regional Council of Governments (DRCOG), and the Mid-American Regional Council (MARC). The interviews were structured around the policies, procedures, and challenges of MPOs' partnership models for TDM services (which agencies operated which services); approaches for TDM across the region, including within the urban core and outlying suburban or rural areas; and performance metrics related to TDM programs and strategies. These MPOs operate regional TDM programs that focus on employer and commuter outreach similar to SPC's CommuteInfo. MPOs are exploring ways to improve TDM data coordination and performance measurement, as well as integrating new mobility services and technologies with program offerings.



Stakeholder Engagement 3.

TDM goals and priorities were developed through the existing conditions analysis, best practices review, and through engagement with stakeholders and the TDM Steering Committee for the Regional TDM Strategic Action Plan:

- Project website at www.spcmobility.org, where project materials and scheduled workshops were posted.
- Stakeholder Visioning Workshop, held 4/5/2019 at the SPC.
- TDM Steering Committee Conference Call, held 4/30/2019 via webinar.
- · Stakeholder Priority-Setting Workshop, held 5/14/2019 at the SPC.
- TDM Steering Committee Conference Call, held 5/28/2019 via webinar.
- TDM Steering Committee Conference Call, held 6/11/2019 via webinar.
- CommuteInfo Forum Meeting, held 8/22/2019 at the SPC.
- TDM Steering Committee Meeting, held 10/24/2019 at the SPC.



3.1 Project Website

A project website was developed at www.spcmobility.org to facilitate engagement with the stakeholders. The website provided information about the project, links to working drafts of deliverables, a calendar with workshop dates, as well as a comment form for stakeholders to submit feedback or questions. A screenshot of the website is shown in Figure 3.



Figure 3: TDM Plan Project Website

3.2 Visioning Workshop

During the April 5th Visioning Workshop, the consultant team provided an Introduction and Planning Context presentation, including highlights from the existing conditions analysis, initial stakeholder survey response, best practices review, as well as a draft vision statement. Attendees broke into three groups to discuss opportunities, challenges, and potential goals for TDM in geographic settings across the region: 1) the urban core, 2) the suburbs, and 3) rural areas and small towns. There were 58 attendees representing municipalities, counties, nonprofits, the private sector, service operators, SPC, and PennDOT.

3.3 Priority-Setting Workshop

During the May 14th Priority-Setting Workshop, stakeholders generated specific actions for each of the TDM goals through facilitated group discussion. Stakeholders were broken into three groups and rotated between goals, building on each other's ideas. Stakeholders developed specific actions using SMART worksheets that outlined the Specific action, Measure, Actors (leads and supporters), Resources (potential costs and sources), Timeframe, as well as next steps. After the workshop, these actions were consolidated into a set of recommended priorities addressing each goal.

3.4 Steering Committee Review

To advise on the development of the TDM Strategic Action Plan, the SPC assembled a TDM Steering Committee comprised of representatives from municipal and county planning offices, PennDOT Districts, the FHWA Pennsylvania Division, transportation management associations, and SPC staff. The Steering Committee was first convened at the SPC on February 28, 2019 to kick off the project and establish the study methodology. The TDM Steering Committee was convened via a webinar conference call to review draft vision statements, goals, priorities, and actions based on preceding tasks and input from the Workshops.



Figure 4: Stakeholders Completing SMART Worksheets at the Priority-Setting Workshop



IV. ACTION PLAN VISION AND GOALS

The TDM Vision Statement describes the ideal future conditions that priorities and activities in the Action Plan are working towards. The TDM Vision encompasses a variety of local perspectives while supporting the overall Regional Vision articulated in the long-range plan Smart Moves for a Changing Region, which is "a world-class, safe, and well maintained, integrated transportation system that provides mobility for all, enables resilient communities, and supports a globally competitive economy." Based on the regional vision, existing conditions analysis, and stakeholder input provided through the online survey and workshops, the TDM Vision highlights the role of demand management with respect to core values of equity, choice, health, environmental sustainability, and reducing dependence on driving alone.

TDM VISION AND DESIRED OUTCOMES



Improved health and safety



Reduced dependence on driving alone



Reduced time spent in traffic delays



Improved access to jobs



Increased access to a variety of affordable, effective travel choices

The Vision Statement for the Regional TDM Strategic Action Plan is:

All travelers across the Southwestern Pennsylvania region have access to, and are motivated to choose, healthy, sustainable, and effective travel options that reduce stress on the transportation network.



Equitable access to destinations for all population groups



Improved environmental conditions (reduced air pollution, greenhouse gases)



livability (walkable, bikable places)

Enhanced community



To achieve this Vision, a set of recommended regional TDM goals were developed. Compared to the Vision, the Goals are more concrete; they provide actionable targets that serve as mile posts along the way to the Vision, which is the desired destination. Stakeholders developed TDM goals using the SMART framework, i.e., Specific, Measurable, Achievable, Relevant, and Time-Bound.

The five goals for the TDM Action Plan are listed below.



1. Enhance the ease of use, connectivity, and effectiveness of transit and shared mobility options as well as bicycling and walking.



2. Increase **employer involvement** to improve workforce access to jobs



3. Increase **public awareness** of travel options and services



4. Promote location-efficient development and design



5. Target opportunities **beyond work trips** and to address non-recurring sources of delay (special events, work zones, weather, and incidents)



REGIONAL STRATEGIC TDM PRIORITIES & ACTIONS

TDM priorities serve as objectives that align regional goals and performance measures with local and regional implementation. Priorities were established through the Stakeholder Priority-Setting Workshop and refined with input from the TDM Steering Committee. Note, the order in which priorities are presented does not necessarily reflect their importance or the order in which they should be pursued.

Priorities are differentiated by the setting(s) in the region to which they apply: the urban core, the suburbs, and small cities and rural areas as described below and shown in Figure 5.



Urban Core: The urban core is defined as the City of Pittsburgh, which serves as the regional hub for employment, education, and entertainment.



Suburbs: The suburbs are defined as urbanized areas outside of the City of Pittsburgh. An urbanized area as defined by the Census Bureau is a continuously built-up area with a population of 50,000 or more, which comprises one or more central places and the adjacent urban fringe.



Small Cities and Rural Areas: Small cities are urban clusters that contain less than 50,000 people while rural areas are outside of urbanized areas or clusters (with 2,500 people or less).



This section describes recommended actions for each priority and TDM goal. Actions were selected by alignment with priorities and goals as well as feasibility and stakeholder support. Actions were differentiated by implementation timeframes, which include short-term (one to five years), medium-term (five to ten years), and long-term (over at least a tenyear period).

Secondary goals addressed by each action are noted using icons presented in Section IV for each of the TDM Action Plan goals.

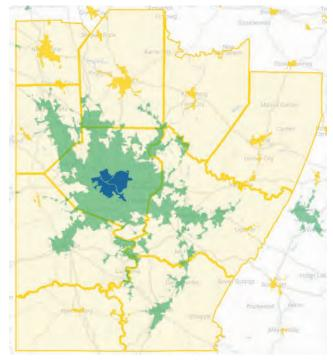


Figure 5: Map of urban core (blue), suburbs (green), and small cities and rural areas (yellow) in Southwestern Pennsylvania





1. **Goal:** Enhance the Ease of Use. Connectivity, and Effectiveness of Transit and **Shared Mobility** Options as well as Bicycling and Walking.



This goal addresses the need to improve the quality of the travel experience for pedestrians, cyclists, and

riders of transit and other shared mobility options. These improvements encompass connectivity between travel modes and destinations, ease of use through safe infrastructure, education, enforcement, and incentives, as well as effectiveness by reducing travel times and increasing availability and frequency of shared mobility services. This goal recognizes that we cannot build our way out of congestion. Roadway improvements should explore options for improved transit, bicycle and pedestrian facilities to increase the capacity of our streets to move more people, not necessarily more cars.



1.1 **Priority: Coordinate connections** among transit providers





Transit agencies can coordinate connections across the region by sharing software for transit scheduling and trip planning for fixed route as well as for paratransit service. Rabbit Transit in York County is running a pilot project with Geisinger Hospital, where multiple counties are coordinating mobility management using Ecolane, which is paratransit software used by all transit agencies in the region for paratransit except for Port Authority's ACCESS. In the pilot, mobility managers can reserve rides using Ecolane on any service in the surrounding counties, which is an important step toward interagency coordination. The SPC's Transit Operators Committee can lead efforts to coordinate service planning between agencies to optimize service based on regional travel flows.

Fare payment is an important point of coordination among transit providers because it affects time, ease of access, and convenience for riders. The ConnectCard system has been a first step toward fare integration that currently works across six out of ten transit providers in the SPC region. In 2020, the Port Authority plans to introduce smartphone payments and home ticket printing, as well as expanded options to purchase tickets at retail outlets. Over the long-term, integrating payment for other transit providers into the suite of fare media options (mobile, smart card, and printed ticket) will improve regional transit connections.

- Coordinate transit schedules and trip planning between counties in shared software. Medium-term.
- Better coordinate commuter transit trips from suburbs to core and vice versa (through transfers at hubs or regionalized service) to improve suburban and rural transit providers' abilities to serve local travel needs. Medium-term.



Establish integrated transit fare payment with contactless credit/debit card that encompasses all regional transit operators, last-mile shuttles and other travel modes, including rideshare and bikeshare. This could potentially be an expansion of ConnectCard. Long-term.

Implementation Partners: Public Transportation Providers, Mobility Service Providers, SPC Transit Operators Committee, County Governments.

1.2 Priority: Adopt new service models for transit and shared mobility services rease their that can effectively increase their geographic coverage and frequency



On- demand and flexible-route services like RideACTA can fill gaps and improve access to fixed-route public transportation. PA Section 1513 program as available funding source for first/ last mile services like RideACTA. It is important to note that while fixed route public transportation providers in suburban and rural areas lack the density and ridership of the urban core, their smaller scale and lack of interdependency between routes and schedules provides more flexibility and the ability to adapt to changing needs. This has been demonstrated by Heritage Community Initiatives Transportation, which operates across 15 municipalities east of Pittsburgh.

Existing transit options for single seat (no transfer) reverse commute needs are limited. There are some existing transit routes serving reverse commute needs, such as the Mid Mon Valley Transit CAL Commuter connecting Downtown Pittsburgh with destinations in California such as California University of Pennsylvania. Among

the approximately fifty vanpools operating in the SPC region on the CommuteInfo platform, only one serves reverse commute needs from the City of Pittsburgh to Boyers. CommuteInfo outreach to employers and suburban and rural areas could highlight vanpool and other emerging shared mobility options to improve access for workers from the urban core.

- Identify priority areas with limited fixed-route transit service to improve first/last mile, city-to-suburb (reverse commute) and suburb-to-suburb travel. Short-term.
- Increase interaction and communication between transportation network companies and public transit agencies to explore mobility on demand solutions. Short-term.
- Develop more options for single-seat (no transfer) reverse commute by transit from the urban core to suburban and rural areas. Medium-term.
- Expand the scope of shared mobility options such as bikeshare and e-scooters at transit stops to provide last-mile solutions. Long-term.

Implementation Partners: Public Transportation Providers, Transportation Network Companies, Mobility Service Providers, Universities, SPC.

Best Practice Example: New Transit Service Models

RideACTA is an on-demand last mile shuttle service that provides shared-ride, flex-route rides between the Port Authority's IKEA Super Stop and local businesses. In early 2019, a mobile app was launched through which users can request rides. RideACTA is operated by the Airport Corridor Transportation Association (ACTA), a transportation management association that covers four airport townships and 75,000 jobs.

³ Pew Research Center (2019). Mobile Fact Sheet. Retrieved from https://www.pewinternet.org/fact-sheet/mobile/





1.3 Priority: Reduce transit and highoccupancy vehicle (HOV) travel times in a cost-effective manner





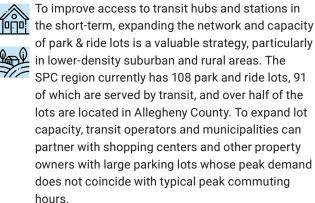
Along with fare cost, travel time is one of the primary factors that affects demand for transit. Reducing transit travel times requires investment in either infrastructure that prioritizes transit vehicle movement through congested corridors or in new and express (limited stop) service that provides more direct routes between significant activity centers. Service planning is undertaken by transit operators. SPC can conduct corridor studies and advise on funding options along with PennDOT in coordination with municipal and county planning offices.

- Develop a metric for competitive project selection processes that reflects transit travel times relative to automobile travel times. The SPC's travel demand model can provide these travel time estimates at the corridor level. Short-term.
- Extend high-occupancy vehicle (HOV) lanes through congested expressways in the urban core. Long-term.
- Extend dedicated bus lanes and transit signal priority through congested areas. Long-term.
- Increase express, limited stop transit service to the suburbs. Long-term.
- Increase cross-town transit service to provide direct routes between destinations outside the urban core. Long-term.

Implementation Partners: Public Transportation Providers, SPC, PennDOT, Municipal and County Governments.

1.4 Priority: Improve access to, and quality of, facilities for shared and active modes of transportation





Infrastructure to improve walking and biking to access transit facilities varies by context. In the urban core, access to busways and light rail right of way can be difficult due to grade separation. The East Liberty Transit Center is an example of a project that enhanced access to a busway station through realignment and opening of streets, sidewalks, streetscaping, a bicycle garage, and an access bridge for pedestrians and bicyclists. In suburban and rural areas, addressing lack of sidewalks or other safe routes for biking or walking to transit stops should be prioritized. Bike lanes and trails may improve network connectivity and transit access across urban, suburban, and rural areas.

- Invest in complete bike lane and trail networks that connect to transit, mobility hubs, and destinations. Long-term.
- Improve sidewalk connectivity to bus stops in suburban and rural areas. Long-term.
- Improve amenities at bus stops along high-traffic corridors, including seating, shelter, and lighting. Long-term.
- Optimize placement of bus stops in suburban areas by local employment centers and multifamily residential development. Long-term.

Implementation Partners: Public Transportation Providers, Municipal Governments, SPC, PennDOT.





Priority: Incentivize use of travel options and park and rides through



discounts and rewards for transit. carpooling, walking, and biking



Incentives can motivate travelers to choose options beyond driving alone while providing a mechanism for data collection to evaluate performance of TDM initiatives. The Walk Pittsburgh program and mobile app provides the groundwork for a multi-modal incentives program, as it features a pedometer that tracks individual walking metrics, displays total statistics by neighborhood, and the overall results from all walkers in the program. Similarly, the Sustainable Pittsburgh Challenge engages commuters through their employers, universities, and institutions, and includes an employee transportation survey to establish an organization's transportation baseline and track progress towards goals. The SPC can engage transit operators to develop bulk discount programs (such as the Port Authority's Job Perks program) and assist operators with outreach and promotion of discount programs to employers.

Reducing or eliminating the cost of transit is a powerful incentive to encourage travelers to choose transit over driving. The Pittsburgh Light Rail provides a fare free zone in Downtown Pittsburgh which include six stations between the North Shore and First Avenue Station, Chapel Hill Transit in North Carolina became fare free in 2002, and annual ridership increased from three million to seven million. Fares are funded by the University of North Carolina for faculty and staff, while the two municipalities served by the system contribute revenue from property taxes and vehicle registration fees.



- Develop a regional incentive program tied to trip tracking, where commuters earn rewards by logging trips by alternative transportation. Short-term.
- Work with transit operators to provide businesses with bulk discount options on purchasing transit passes for employees. Short-term.
- Develop fare-free transit programs for specific locations or for low-income riders to improve equity and access. Medium-term.

Implementation Partners: Transportation Management Associations, Public Transportation Providers, Municipal and County Governments, Nonprofits, SPC.

1.6 Priority: Improve pedestrian and bicycle network connectivity, including connections to other modes





In the short-term, promoting trails and trailhead parking for bicycle commuting may be beneficial in suburban and rural areas where routes between destinations might be limited to highways or other high-speed, high-volume arterials that are not bicycle-friendly. This is in line with the Active Transportation Plan's Trail Functional Classifications that identify regional, community, and local trail connections. Over the medium- and long-term, SPC can provide technical assistance and resources to municipalities and counties to adopt policies and ordinances that support the quality of the bicycle and pedestrian network. For example, SPC could develop an incentive for PennDOT and local bureaus of transportation to incorporate sidewalks into roadway projects.

- Promote trailhead parking to encourage more travel by bicycle. Short-term.
- Develop a policy directive and technical guidance for incorporating appropriate transit, pedestrian, and bicycle infrastructure into roadway projects including any Intelligent Transportation Program (ITP) project and major corridor reconstruction projects (Rt. 30, 22, 65). Medium-term.




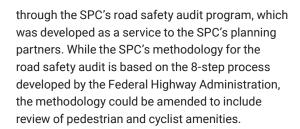
- **Encourage agencies to adopt Complete Streets** Policies and multimodal design standards for urban arterials and commercial corridors. Medium-term.
- Provide incentives to municipalities to institute sidewalk ordinances and ensure that all roadway projects in these municipalities include sidewalks that adhere to ordinances. Medium-term.
- Retrofit car-centric development by adding pedestrian infrastructure to old shopping strip malls and connecting to nearby residential neighborhoods. Long-term. 🔮 🀠
- Require trail expansion with development and road building to create a connected and integrated regional trail network. Long-term. 👺 🥌
- Expand last-mile solutions between transit stops and activity centers with connective sidewalks and bicycle facilities. Long-term.

Implementation Partners: SPC, PennDOT, Municipal and County Governments, Developers.

Priority: Improve pedestrian and cyclist safety through enforcement, infrastructure, and technology







- Improve safety of walkable and bikeable places through enforcement and educational campaigns targeted toward motorists to reduce unsafe behavior such as speeding and illegal parking on sidewalks or bicycle facilities. Short-term.
- Deploy low-cost and tactical infrastructure improvements for bicyclists and pedestrians. Short-term.
- Add review of pedestrian and cyclist amenities to the SPC's road safety audit methodology.
- Deploy smart traffic signals that coordinate with movement of pedestrians and cyclists. Medium-term.
- Provide project sponsors with bicycle facility design guidelines that accommodate all ages and abilities to create an inclusive and accessible bicycle network. Medium-term.
- Separate pedestrian movement from bicycle movement to prevent collisions. Long-term.


Implementation Partners: PennDOT, SPC, SPC Planning Partners, Law Enforcement, Nonprofits.



Goal: Increase **Employer** Involvement to Improve Workforce access to jobs.



Employer involvement with TDM is critical for amplifying public traveler resources and providing commuters with benefits that support meaningful access by shared and active modes of transportation. However, employers' motivations for engaging with TDM vary significantly across Southwestern Pennsylvania: ranging from parking pressure in urban core environments to workforce access issues in peripheral areas. Employers have a strong influence over traveler mode choice for work trips through location decisions, scheduling policies, onsite amenities, provision of parking, and commuter benefits such as pre-tax or subsidized transit passes. To involve employers, SPC and partner agencies can expand existing programs to encourage businesses to engage with TDM strategies and facilitate cost-sharing arrangements to fill gaps in existing transportation networks and thereby improve jobs access.



What Does ENCOURAGEMENT Look Like?

Encouraging employers, developers, and other stakeholders to support TDM encompasses a wide range of actions that can be carried out by TMAs, the CommuteInfo program, professional membership organizations, municipalities, and nonprofits. These actions include:

- Providing technical assistance, including commute management and consulting services, that address site access issues.
- Presenting the business case for TDM to educate organizations that are unaware.
- Administering designation programs or challenges for alternative commuting that align with corporate social responsibility goals, such as sustainability or wellness.
- Providing incentives to employers or developers to implement TDM strategies. Incentives could be additional services. amenities, recognition, or development bonuses.

2.1 **Priority: Establish cost-sharing** arrangements between employers









To facilitate cost-sharing arrangements between employers and transit providers, chambers of commerce and municipalities can administer community-level surveys to identify jobs clusters that are lacking connections to transit hubs. These job clusters may present opportunities to convene employers to partner, invest in amenities for transit, pedestrians, and cyclists, coordinate shift schedules, and share the costs of a shuttle similar to RideACTA with public transportation providers or private mobility service providers. In the urban core, there may be opportunity to streamline private shuttle service that is redundant with public transportation service, including shuttles for staff and students provided by the University of



Pittsburgh Medical Center (UPMC), Carnegie Mellon University, University at Pittsburgh, and Chatham University (in Oakland, Allegheny County). SPC could advise on potential funding sources beyond existing operating budgets of transit providers to pursue new cost-sharing arrangements with employers.

- Encourage employers to jointly provide low cost/free transportation from main transit hubs (i.e. last mile shuttle sharing and circulator systems). This can start with community-level surveys to identify partnership opportunities. Short-term.
- Establish fund for employers to pay for transit operations, last-mile infrastructure, and bus shelters around their worksites, and/or to increase weekend and evening transit service. Medium-term.
- Redeploy institutional shuttles for first/last mile connections to transit. Funding for private employer shuttles and University shuttles could instead be redirected to pay into public transit. Medium-term.

Implementation Partners: Transportation Management Associations, Chambers of Commerce, Universities, Municipal and County Governments, SPC.



2.2 Priority: Expand employer participation in supporting commuting options



Encouraging employers to support commuting options is a powerful strategy to normalize alternative transportation. However, encouragement requires a multifaceted approach because the impacts of employee transportation on organizational turnover, absenteeism, and productivity are not clear to most employers. Encouragement should therefore establish a compelling business case for TDM through outreach and communication in partnership with private sector leaders, highlighting conditions such as the region's low unemployment rate. Public agencies can lead by example with their own employees, as shown by the Smart Commute Rewards pilot program for the City of Austin, Texas, which provides vacation time rewards for employees that use sustainable commuting options. Encouragement also includes developing bulk discount or incentive programs for employers to support transit over parking, as well as employer recognition programs like Sustainable Pittsburgh.

- Develop a business-to-business outreach toolkit to demonstrate the business case for TDM to employers and developers in urban, suburban, and rural settings. Toolkit materials could include pamphlets, a program catalog, and other printed materials, as well as digital media such as videos, webinars, or original articles published in regional industry newsletters. Short-term.
- Increase education and outreach to employers on the available transportation options and the benefits of alternatives through expansion of regional and local commute-focused programs, including CommuteInfo, TMAs and local government efforts. Short-term.
- Offer technical assistance to municipalities, business districts and major employers who may benefit from a transportation management association. Short-term.
- Encourage major employers to use existing employer programs such as the Port Authority's





- Job Perks, and to follow Pitt/CMU/Chatham leads on providing passes at discounted rates to employees, students, and clients. Short-term.
- Encourage employers to provide bicycle parking and amenities for cyclists, including showers, lockers, repair stations, etc. Also, encourage employers to provide bikeshare and carshare memberships to employees. Short-term.
- Leverage employer recognition programs such as Sustainable Pittsburgh, Best Workplaces for Commuters, and Bicycle Friendly Business certifications to motivate employers to implement TDM. Short-term. 🖄
- Engage with employers and health insurance providers to incorporate active commuting into wellness programs and incentives. Medium-term.
- Foster connections between municipalities and employers to educate employees about available travel options. Medium-term 🔯
- Encourage employers to provide or subsidize transit passes instead of parking passes. Medium-term. 🥶
- Disincentivize parking: Phase out prepaid monthly parking leases. Require daily parking payment and/or parking cash-out. Long-term.
- Develop Live Near Work Programs that work directly with employers to incentivize employees to purchase or rent homes in neighborhoods that are accessible to employment by non-SOV modes. Long-term.

Implementation Partners: Municipal Governments, Chambers of Commerce, SPC, Transportation Management Associations, Universities, Parking Operators, Public Transportation Providers, Mobility Service Providers.





3. **Goal:** Increase **Public Awareness** of Travel Options and Services



Increasing awareness of travel options and services is an important first step in reducing demand for driving alone, as travelers must first be aware of available mobility options before they change their behavior. This is especially true in regions like Southwestern Pennsylvania where driving alone is the dominant and default travel mode. Additionally, increasing awareness of the benefits of shared and active travel options and services (including environmental, health, and financial) will improve the motivation of travelers to use those options.

What Does Awareness Look Like?

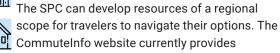
Awareness takes on a variety of forms, including:

- Recognition of existing travel programs and services such as CommuteInfo and their applicability.
- Interaction with resources and tools that provide information on travel options.
- Understanding of the personal and societal benefits of shared and active modes of transportation.
- Contemplation of using existing travel options and services.

Awareness is typically measured through surveys, program enrollment, or web traffic analytics. Strategies for increasing public awareness of travel options and services include regional marketing to travelers and employers, targeted marketing to activity centers and corridors, digital outreach, and incentives.

Priority: Develop resources for travelers to navigate regional options







ride-matching services for the region's vanpools, carpools, and bikepools as well as online tools like a park and ride lot map and commute cost calculator. The CommuteInfo website could be expanded to include more online tools and mobility options, as well as a trip tracker. An online, interactive regional transit map would be a particularly valuable addition to the CommuteInfo website that the SPC could lead in coordination with the Transit Operators Committee.

- Develop CommuteInfo online platform through the SPC into a regional one-stop shop for travel options that integrates all mobility services and active transportation opportunities in ridematching, trip planning, trip tracking, and other resources. Short-term.
- Develop a regional transit map through the SPC along with a coordinated public relations campaign to increase awareness of transit options. Short-term. 🐠 👺

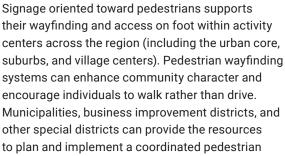
Implementation Partners: SPC Staff, SPC Transit Operators Committee, Public Transportation Providers, Mobility Service Providers.





3.2 Priority: Improve signage for travel options and services





Implement pedestrian wayfinding systems where population density exists. Short-term. 🐠 🔮

wayfinding system. Conversely, signage along

highways and other high-traffic corridors will reach

Implement signage along major roadways that advertises transit and carpooling by promoting CommuteInfo. Medium-term.

Implementation Partners: Municipal Governments, PennDOT, SPC, Business Improvement Districts, Transsportation Management Associations.

3.3 Priority: Use marketing campaigns to increase awareness of travel options





large numbers of drivers.



Marketing campaigns (both mass and differentiated to target populations) can be a fast and effective strategy to increase awareness of travel options and services among a large group of people. The CommuteInfo website was recently redesigned as a part of a broader marketing campaign targeting individual commuters through radio, television, outdoor, and online advertising. The results of this campaign can inform future marketing efforts by the SPC for the CommuteInfo program. Identifying a media partner would help to develop a broader message about travel options that resonates with a general regional audience. Meanwhile, partnering with stakeholders to promote TDM would provide more targeted marketing to reach individuals and networks based on partners' missions.

Transit agencies could promote and incentivize transit by designating special events that offer fare-free rides or encourage riders to teach others how to use transit.

- Refine mass/social media campaigns that alert the public to travel mode options, benefits, and tools on the CommuteInfo platform. Short-term.
- Identify media partner and broader message to communicate benefits of commuting alternatives. Short-term.
- Partner with organizations to promote TDM with respect to specific mission-driven outcomes, such as environmental sustainability, reducing carbon footprint and greenhouse gas emissions, physical health, work-life balance, and financial well-being. Short-term.
- Designate recurring day(s) to promote and incentivize transit, such as "teach your friend how to ride the bus day", free transit, and/or "give transit a try" days. Short-term. 🐠

Implementation Partners: SPC, Media, Nonprofits, Public Transportation Providers.

Best Practice Example:

TDM Marketing and Outreach Campaigns

Marketing and outreach campaigns are essential to raise awareness of travel options and promote the benefits of shared and active modes of transportation. In the Pittsburgh region, the SPC's CommuteInfo program and TMAs already conduct marketing and outreach activities, primarily to employers. Targeting employers and commuters within specific subareas, particularly through digital outreach and social media marketing has proven effective by the 511NY Rideshare Program, Clean Air New York, and Oregon DOT. To incentivize transit, the Butler County Transit Authority and New Castle Area Transit have coordinated on a promotion called "Week 3 is Free", which gives free commuter transit trips to Pittsburgh during the third week of June, July, and August.



3.4 Priority: Provide school-based education about available travel



Developing school-based educational programs about travel options is a broad strategy to reach young people before they have formed their own travel habits. The City of Pittsburgh school district already provides education to students about travel options and safety. PennDOT has developed lesson plans, guides and other evaluation tools for safe routes to school, as well as training materials for bicycle education and cross guards. The National Center for Safe Routes to School also provides materials and trainings for school-based education. The SPC has contacted every school district in the 10-county region and could connect schools outside of the Pittsburgh district to these resources to help standardize and mainstream school-based

· Support local communities in establishing new Safe Routes to School programs and in sustaining and enhancing existing efforts. Short-term.

education about travel options in the region.

Implement school-based educational program on walking, biking, and transit. Medium-term. 🐽

Implementation Providers: School Districts, SPC, PennDOT, Transportation Management Associations, National Center for Safe Routes to School.









Transportation Demand Management (TDM) Strategic Action Plan





4. **Goal:** Promote Location-Efficient Development and Design



Location-efficient development refers to new or rehabilitated land development projects that are sited near public transportation (transit-oriented development or TOD), existing amenities, services, and activity centers to improve access by shared and active modes of transportation. In addition to the surrounding context, location-efficient development is characterized by mixed-use design and features that accommodates pedestrians, cyclists, and transit riders in order to reduce dependency on driving.

Priority: Improve access to existing development







Existing suburban retail development across the country and in the SPC region is experiencing higher vacancy and undergoing redevelopment due to the rise of e-commerce and shifting consumer preferences. This presents an opportunity to retrofit suburban shopping centers into new developments that better fit community needs, including mixed-use activity centers that support access by alternative transportation. Additionally, industrial and office parks can partner to establish connections and amenities for pedestrians and transit to create vibrant campuses that help to attract and retain workers. Municipalities support redevelopment through planning documents, zoning ordinances, and development incentives. Private landowners, industrial development agencies, and chambers of commerce can help to connect businesses with redevelopment opportunities and resources.

- Promote existing Complete Streets and Safe Routes to School programs (e.g. by the City of Pittsburgh) to municipalities and developers to encourage access improvements to locationefficient development. Short-term.
- Establish partnerships between industrial and office parks to promote connectivity and design as a walking campus. Medium-term. 🚭 🤢
- Identify alternate uses and retrofits for rural/ suburban shopping centers to add pedestrian infrastructure & improve transit service. Long-term. 🐠 👺

Implementation Partners: Municipal Governments, Developers, Chambers of Commerce, Industrial Development Agencies.









Priority: Encourage residents to live in locations that reduce driving needs



Live Near Work programs incentivize residents to live in areas that are accessible by alternative transportation, often in core urban neighborhoods that have historically struggled with disinvestment. Financial assistance for purchasing, renting, or improving the exterior of a home is provided by nonprofit housing programs or municipalities, which generally require employers to contribute a match to offer financial incentives to their employees. Some Live Near Work programs across the country are funded primarily by philanthropic foundations.

Encourage new residents to live near their employment through Live Near Work programs. Long-term.

Implementation Partners: Municipal Governments, Nonprofit Housing Programs, Employers, Philanthropic Foundations.



4.3 Priority: Modify policies and land use plans to promote smart growth, as well as zoning, subdivision, and development regulations to promote TDM-supportive site design



Municipalities and counties have the authority to regulate land use and development through plans, policies, and ordinances to promote smart growth and TDM-supportive site design. The SPC can influence municipal and county planning decisions through subarea studies, guidance, and educating consultants preparing municipal plans that contact the SPC for data such as growth factors. The SPC has already led programs and education at the municipal level such as the Water Resource Center and the Regional Traffic Signal Program.

- Educate municipalities about economic resilience of mixed-use developments, how to generate a resilient tax base, and how developments can be better connected with the needs of communities. Short-term.
- Encourage collaboration among localities to reduce competition for development and tax revenues, which can lead to poorly placed development. Short-term.
- Encourage municipalities and counties to adopt comprehensive plans that include higher-density development near transit. Medium-term.
- Encourage municipalities to plan neighborhoods around employment centers. Medium-term.
- Provide technical assistance to municipalities to revise zoning ordinances or to implement comprehensive planning efforts around transit stations, such as "Transit Station Access" or "Last Mile" plans. Medium-term.
- Encourage municipalities to require transit-oriented development (TOD) along any transit line carrying more than one million riders per year, as well as along busways and light rail. Medium-term. 🐠 🖄



- Encourage municipalities to incorporate smart growth principles into zoning and development regulations to avoid greenfield development and create infill and higher-density development near transit, existing infrastructure, and walkable shopping districts. Medium-term.
- Change traffic impact analysis requirement to require new development to implement TDM strategies and promote all modes, including offering incentives such as free or discounted transit passes. Medium-term. 🥶
- Revitalize historic walkable towns and neighborhoods. Long-term. 🔮
- In rural areas, locate employment near village centers so that jobs are more accessible to rural residents. Long-term.

Implementation Partners: SPC, Municipal and County Governments, Developers, Chambers of Commerce.

Best Practice Example: TDM Ordinances

Some municipalities have passed TDM ordinances that require new developments to estimate travel demand, establish trip reduction targets, and commit to implementing TDM strategies, then report on performance. Municipalities that have done this include: Arlington County, VA; Cambridge, MA; Contra Costa County, CA; Alexandria, VA; Montgomery County, MD; Rockville, MD; Buffalo, NY; and San Francisco, CA. For example, the City of Buffalo's TDM Policy Guide requires most new developments over 5,000 square feet and major renovations over 50,000 square feet to prepare TDM plans which commit to strategies that reduce the site's estimated vehicle trips and parking demand by 10%–20%. Implementation status reports to the City are required six months after occupancy and then every two years.4 The City of Pittsburgh requires TDM plans for developments that are within certain zones or meet specific trip generation criteria.

4.4 Priority: Establish development incentive programs for TOD and III for incorporating TDM



Development incentive programs would reward projects that incorporate TDM with density bonuses, tax credits, tax abatements, cash grants, forgivable loans, and permitting fee waivers. Taxing and land development control authorities including municipalities and counties can offer development incentive programs. The SPC and regional partners such as the Green Building Alliance and Sustainable Pittsburgh could showcase best practices and development recognition programs to developers via county and municipal planning offices.

- Establish developer density bonus for locationefficient development, including transit-oriented development. Short-term.
- Establish incentives for creating affordable housing near transit. Short-term.
- Leverage existing development recognition programs, including the Green Building Alliance and Leadership in Energy and Environmental Design (LEED), to motivate developments to implement TDM strategies. Short-term.

Implementation Partners: Municipal and County Governments, Developers, Nonprofits, SPC.



City of Buffalo. 2017. Transportation Demand Management Policy Guide. Retrieved from https://www.buffalony.gov/DocumentCenter/View/5400/TDM-Policy-Guide---Adopted-2017-03-27?bidId=



4.5 Priority: Manage the development of parking supply

Municipal zoning ordinances that include minimum parking requirements can cause new developments to oversupply parking. The City of Pittsburgh has developed TDM Guidelines that proposed developments submitting traffic impact studies must adhere to in order to pass site plan review. The CommuteInfo program has worked with employers such as UPMC and FedEx to manage parking supply by designating spaces for high-occupancy vehicles.

- Encourage municipalities to reform parking requirements: eliminate parking minimums for new developments, to reduce parking requirement for developments located near transit connections, to replace development parking requirements with comprehensive TDM plans, or to require developments to undertake and report regular parking occupancy counts. Short-term.
- Encourage developments, employers, and institutions to provide preferred high-occupancy vehicle (HOV) parking spaces as an incentive for ridesharing. Short-term. 🐠 🚭
- Where appropriate, encourage "parking district" planning when parking can be managed, priced and shared between times of day and different users. Long-term.

Implementation Partners: Municipal Governments, SPC, Developers, Transportation Management Associations, Parking Operators.

Best Practice Example: Parking Reform

The cities of Buffalo, Hartford, San Francisco, and Minneapolis have eliminated minimum parking requirements for new developments citywide, while San Diego and Sacramento have eliminated them near transit stops. Demand-responsive parking pricing can also manage demand: a dynamic parking pricing program in San Francisco has reduced VMT by 30%. The states of California and Rhode Island have enacted mandatory parking cash-out policies, requiring large employers to offer a cash benefit as an alternative to parking subsidies.

4.6 Priority: Facilitate private-sector investment in travel options and location-efficient development and design

To facilitate private sector investment in travel options and location-efficient development, municipalities should connect potential investors with location-efficient available properties and transit agencies to align with smart growth planning and policy goals early in the development process. This may involve development regulations or educating the private sector about the long-term financial returns of location efficiency in the SPC region, as many investors select locations based on low land costs without considering accessibility.

- Establish cost-sharing arrangement between development and transit to expand scope of transit, such as providing developments that build less parking with more transit service if development contributes a percentage of savings from reduced parking costs towards transit operations or amenities. Long-term. 🤲 🖷
- Connect businesses with transit while in the development stage so that employment can locate employment in transit-rich, mixed-use areas. Long-term. 🐠 🔯
- Support transit agencies and municipalities in implementation of transit-oriented development (TOD) guidelines and policies, as well as Transit Revitalization Investment Districts (TRIDs). Long-term.

Implementation Partners: Transit Agencies, Municipal Governments, Developers, Employers, Investors, SPC.



Goal: Target 5. Opportunities **Beyond Work Trips** and to Address



Non-Recurring Sources of Delay Work trips are the largest single category of trips, though they make up less than one-third of all

travel—comprising on average 31% of weekday trips across the nation. There is need to manage demand for the remaining 69% of trips and non-recurring sources of delay. While TDM traditionally focused on the journey to work and peak period congestion, demand management is increasingly used to address other travel purposes, including personal trips, special events, weekend recreational trips, emergencies and incidents, as well as travelers in highway work zones. Because demand for these travel purposes are not predictable or recurring to the degree that work trips are, addressing them requires different TDM strategies and communication mechanisms.

5.1 Priority: Encourage and educate travelers to reduce driving for diverse trip types





To connect travelers to alternative travel options for errands, recreation, and other personal trip types, there is need for community-based outreach and marketing. Reaching population groups such as the elderly and disabled about free or discounted transportation options available to them requires partnership with human services organizations. The Allegheny A to B Transportation Planner is a resource developed by Age-Friendly Greater Pittsburgh that connects residents with accessible transportation options based on their needs and eligibility for specific programs. Transit agencies in outlying counties such as Westmoreland, Favette, and Indiana provide free or reduced fare shared rides for seniors over 65. Transit agencies in outlying countieThe SPC could partner with organizations like Bike Pittsburgh, Walk Pittsburgh, and chambers of commerce to promote walking and biking to everyday amenities within neighborhoods as well as living and aging in place.

Another strategy to reduce driving for a range of travel needs is through "trip chaining". Trip chaining is when travelers link together a series of trips between two main destinations such as home and work, combining trips together to reduce vehicle miles traveled (VMT). For example, on the way to work from home, stops could be made at a daycare and a coffee shop. Trip chaining is most effective with long commutes and within areas that have poor transit access or no transit access, because any automobile tripcan become part of a trip chain. Employers and organizations can encourage trip chaining in a manner similar to how they encourage carpooling, but trip chaining works best when there are less restrictive policies open to supporting more individual needs.

- Connect elderly and disabled individuals to free ride services for medical/other needed travel (groceries, etc.). Short-term. 🥶 🔯
- Encourage walking and biking to everyday shops/services. Short-term. 🥶 🔯
- Encourage trip chaining for all commute trips and as a part of everyday life. Short-term. 🚭 😰

Implementation Partners: SPC, Human Services Providers, Public Transportation Providers, Walk Pittsburgh, Bike Pittsburgh, Business Improvement Districts.

Best Practice Example: Alternative **Transportation encouragement programs**

In Australia, the TravelSmart program works to encourage voluntary changes in travel behavior. One of their programs works to decrease automobile reliance for school trips by promoting transit alternatives through education. This effort was shown to reduce car use by 4-15% and increase non-motorized travel in the process. In Portland, SmartTrips works to promote alternatives to driving alone and targets specific areas of Portland with individualized marketing and outreach. Every year, a new area is added and through the program a 13% reduction in drive alone trips from the 7,400 participating households was observed.





5.2 Priority: Enhance transit services and tools to better serve non-work trips, including special events



To enhance services and tools for non-work trips, the SPC could provide technical assistance to transit operators to enhance service beyond peak hour commute trips to the urban core. The SPC could provide dynamic ride-matching software on the CommuteInfo platform to better serve individual, ad-hoc trips rather than recurring commutes. Alternatively, the SPC could promote a third-party ride-matching app like Waze Carpool on the CommuteInfo website. Enhanced transit tools could build off existing technology, such as the Mid Mon Valley Transit Authority's bus tracker TraXster, which provides real-time information by online map, phone, scan, or text. In addition to providing technical assistance to employers, CommuteInfo outreach staff could work with entertainment venues to develop TDM strategies for special events, including promoting travel options, improving transit service, and providing discounts to attendees.

- Develop methodology for measuring transportation system impacts of special events and work zone construction using available real-time data such as Streetlight Insight and other vehicle probe sources. Short-term.
- Provide or promote dynamic ride-matching software that allows travelers to find rideshares for non-recurring trips, such as shopping or recreation. Short-term.
- Facilitate partnerships between hosts of special events to promote multiple events, and possibly offer discounts to attend multiple events to disperse traffic. Short-term. 👯 🖄
- Encourage operators of special events to provide information about travel options (including transit) with online ticket purchase, email or reservation notification, and potentially provide discounts for using non-SOV modes. Short-term. 🐠 🖾
- Implement "take transit" and "park & ride" promotions for special events through signage, radio ads, paid media. Short-term. 😢

- Partner with entertainment venues to improve transit service to the urban core during special events, evenings, and weekends. Medium-term.
- Provide technical assistance for transit operators to expand/enhance transit service beyond peak trips to and from the core, including weekend and/or night transit service (past 2 am) as well as crosstown service. Long-term.

Implementation Partners: SPC, Entertainment Venues, Special Events Operators, Public Transportation Providers, Mobility Service Providers, Media.

5.3 Priority: Integrate demand management strategies into construction and work zone management



PennDOT District offices, along with Allegheny County and the City of Pittsburgh, can coordinate alerts about construction projects along significant regional corridors with transit agencies, transportation management associations, and CommuteInfo to promote transit, carpooling, use of park & ride lots, and alternative routes to avoid delay.

- Coordinate communication about construction activity and promote non-SOV modes along corridors under construction. Short-term.
- Enhance TMA construction alerts to include robust modal options. Provide alerts well in advance of detour. Short-term.
- Implement "take transit" and "park & ride" promotions for construction and traffic detours through signage, radio ads, paid media. Short-term
- Establish more efficient construction flow procedures. Medium-term.

Implementation Partners: PennDOT, SPC, Public Transportation Providers, Transportation Management Associations, Media.





Transportation Demand Management (TDM) Strategic Action Plan

5.4 Priority: Integrate demand management into incident management and emergency management



To integrate TDM into incident management, the SPC Traffic Incident Management Steering Committee could coordinate with Traffic Management Centers and public safety communicators to incorporate messages about TDM into traveler alerts and message boards. In the medium-term, the SPC could provide technical assistance to municipal planning offices preparing emergency management plans to incorporate TDM strategies and regional resources. Pennsylvania law requires each municipality to maintain a disaster emergency management plan to prevent and minimize damage, coordinate effective response, and provide relief and recovery.

- Encourage alternate work hours in bad weather. Short-term. 🖄
- Integrate TDM into emergency preparedness planning. Medium-term.
- Provide technical assistance to agencies planning for mitigation and resolution of system disruptions, including interruptions to transit service, road closures, and other incidents. Medium-term.

Implementation Partners: SPC Traffic Incident Management Committee, SPC Staff, Traffic Management Centers, Public Safety Communicators, Municipal Governments.

Best Practice Example: Integrating TDM into incident and emergency management

The Walt Disney Company, NYSDOT, the University of Arizona, VDOT, Seattle DOT, and CDOT have implemented TDM strategies for emergency preparedness, special events, and facility construction and closures. These strategies ensure commuters can telework and get home when transit is down due to emergencies, provide assistance with navigation and carpooling during special events, and minimize interruptions during facility construction or closure.

5.5 Priority: Manage transportation system impacts of freight and







Consumer package deliveries are increasing in frequency due to the growing popularity of e-commerce. In addition to generating emissions and congestion, large delivery trucks can also obstruct urban streets and may block access to bicycle lanes. 5, 6, 7 To reduce the number of delivery locations and truck idling times, logistics companies have made agreements with retail chains such as convenience stores, grocery stores, and others to install secure storage lockers, which guard packages until claimed by the consumer. These lockers benefit consumers by reducing theft, they reduce costs for logistics companies, and they also benefit the businesses that host them.

- SmartCitiesDive. 2018. Managing the curbside in the age of e-commerce and congestion. Retrieved from https://www.smartcities dive.com/news/curbside-ecosystem-e-commerce-congestion -ups/517347/
- ⁶ Logistics Management. 2018. UPS announces Seattle-based cargo eBike pilot program. Retrieved from https://www.logisticsmgmt.com/ article/ups_announces_seattle_based_cargo_ebike_pilot_program
- ⁷ Streetsblog USA. 2017. UPS Kicks Off Year-Round E-Trike Delivery Service in Pittsburgh. Retrieved from https://usa.streetsblog.org/ 2017/11/13/ups-kicks-off-year-round-e-trike-delivery-service-inpittsburgh/



In 2018, Whole Foods benefited from Amazon lockers as it observed an 11 percent increase in micro visits in stores containing Amazon lockers. Cities have also explored the concept of flexible curbside uses or flex zones in response to curbside space being needed for more than parking.8 Flexible curbside spaces or flex zones are typically present in urban areas that lack space for designated loading zones. Curb use can be set on an hourly schedule to switch from freight loading to hosting vendors, a market, and public seating while infrastructure and delivery lockers are installed on a more permanent basis. Finally, the curbside area can serve as a pick-up/drop-off zone and transit stop for the entire day.

- Encourage businesses (particularly retail in urban and suburban areas) to incorporate secure storage locker facilities into their stores. Short-term.
- Expand existing partnerships and create new partnerships with logistics companies to use e-bikes as a delivery method over trucks where applicable in urban areas. Short-term. 🥶 🖄
- Establish curbside management programs to manage truck deliveries with other needs. Medium-term.

National Association of City Transportation Officials (NACTO). 2017. Blueprint for Autonomous Urbanism. Retrieved from https://ladot.io/ wp-content/uploads/2019/01/BAU_Mod1_raster-sm.pdf

Best Practice Example: Managing Impacts of Freight and Deliveries

UPS and the city of Seattle are testing out a pedal-assist cargo e-bike and customized modular trailer partnership to deliver packages to select areas around Seattle. The pilot is expected to reduce emissions, traffic congestion, and noise. The e-bikes will also be able to take more direct routes than trucks because of their access to bike lanes and sidewalks in restricted urban areas and won't need to idle on streets or double park. The City of Pittsburgh also started a similar program with UPS in 2017. Additionally, the City of Fort Lauderdale has implemented a curbside management program that includes daytime delivery zones and bike lanes (most are protected) to discourage double parking, unloading in travel lanes, and to support the UPS e-trike pilot program. Some of the delivery zone spots become parking overnight.



VI. IMPLEMENTATION AND MONITORING

The foundation for implementing the priorities and actions to achieve regional goals outlined in the preceding section of the Strategic Action Plan is to establish mechanisms for integrating demand management in planning and project development. This integration initially emerged from the Visioning Workshop and Steering Committee review as a regional goal in line with the others presented in this plan. However, because integrating TDM into planning and project development underlies all recommended activities in the plan, this goal (along with its priorities and actions) were adapted into the following guidance for implementation. Monitoring implementation through performance measurement of TDM activities in coordination with the SPC's overall performance management process will ensure that the region is making progress toward its goals. This section provides recommendations for implementing TDM through planning and project development as well as monitoring TDM activities through performance measurement.

1. Integrating Demand Management in Planning and Project Development

Integrating demand management into planning and project development was initially identified as a regional goal during the stakeholder visioning workshop. Because integration relates to the implementation process rather than outcomes of TDM, the priorities and actions are described in this section, separate from the preceding core goals. Short-term actions serve as next steps for implementing the Regional TDM Strategic Action Plan, as they provide a foundation for all other recommended goals, priorities, and actions.

Integrating TDM into regional planning and policy

As the Metropolitan Planning Organization for Southwestern Pennsylvania, the SPC plays a central role in TDM planning and policy at the regional level through the metropolitan planning process and short-range programming of federal transportation funds. In the short-term, the SPC can establish a regional TDM Committee to oversee implementation of the TDM Action Plan and advise the SPC Board on applicable priorities and actions. The SPC currently convenes a group of stakeholders engaged in TDM through the CommuteInfo Partners Forum, which could evolve into the TDM Committee. The TDM Committee can support PennDOT District offices to leverage the PennDOT Connects policy to engage with municipal planning offices and citizens groups in the early phases of transportation project development.

The SPC's long range transportation plan Smart Moves for a Changing Region identifies "Prioritize and Streamline" as a key strategy to advance the regional goal of Connected Mobility. This strategy employs holistic planning for mobility and accessibility when developing and prioritizing projects and make transportation improvements fit community context and enhance local quality of life. To facilitate coordination, SPC could serve as a clearinghouse for plans and information about projects, helping to ensure that potential partners connect while projects are in the planning and design phases.

Recommended actions to integrate TDM into regional planning and policy include:

Establish a regional TDM Committee to advise the SPC Board, which includes representation from SPC, PennDOT, municipalities, educational institutions (including researchers), transit operators, transportation management associations (TMAs), parking operators, emergency responders, and more. Short-term.



Potential activities of the TDM Committee include:

- Evaluate expansion of TMA models to other parts of the region without existing TMAs.
- Examine current and past TMA activities to expand reach of programs.
- Evaluate sources and responsibilities for updating TDM performance measures.
- Develop key TDM performance measures and ensure they are integrated with SPCs overall performance management program. Short-term.
- Leverage PennDOT Connects to encourage local municipalities and citizen groups to participate in meetings at the grassroots level to address community needs. Short-term.
- Better integrate travel options in regional transportation funding priorities. Medium-term.
- Influence municipalities and counties to adopt land use policies that generate more sustainable development. Long-term.
- Prepare a State of the Region report (modeled after the Forces of Change report) published semi-regularly with a dashboard to compare travel and demographics trends that can also be used to filter at the municipalities. Long-term
- Advocate for regional commute trip reduction ordinance that requires employers above a certain size to implement TDM strategies and report on results. Long-term. 💮 👺 👛

1.2 Integrating TDM into local planning and project development

Integrating TDM into local planning and project development relies on the authorities of municipalities and counties to regulate land use. In the short-term, local governments, institutions, and place-based nonprofits can support neighborhood-level TDM initiatives by connecting them with resources (including funding, tools, and partnership opportunities) to sustain operations and potentially scale up. For example, the nonprofit organization Bike Pittsburgh started in 2002 as a neighborhood-level initiative that grew to serve the Greater Pittsburgh area through partnership with Sustainable Pittsburgh, the Pittsburgh Downtown Partnership, the City of Pittsburgh, and philanthropic funders. The SPC could work with counties to establish incentives such as special grant programs for municipalities to develop land use regulations and ordinances that support accessible transportation networks and encourage development that is linked to or drives transportation access.

Recommended actions to integrate TDM into local planning and project development include:

- Emphasize neighborhood-level TDM initiatives as the starting point for larger-scale programs. Short-term.
- Support municipalities in using Safe Routes to Schools principles and implementation tools. Short-term.
- Encourage and assist municipalities in implementing context sensitive street design. Short-term.
- Establish incentives for complete streets, mixeduse zoning, sidewalk ordinances, and bike parking ordinances. Medium-term.
- Encourage municipalities to integrate TDM into the planning and permitting process for developments to accommodate transportation impacts and provide mechanisms for implementation. Long-term.
- Provide technical assistance to municipalities in preparing TDM plans to ensure consistency across the region, particularly with respect of



survey methodology, metrics, and reporting. Long-term.

1.3 Integrating TDM into transportation project selection and programming

Translating goals from planning to project selection and programming can be difficult across the diverse urban, suburban, and rural contexts of the Southwestern Pennsylvania region, and this applies to TDM. The SPC's Transportation Improvement Program (TIP) is the primary mechanism by which transportation projects in the SPC region are selected to receive state and federal program funds. In the short-term, auditing the TIP for TDM- supportive principles like smart growth will help regional stakeholders to understand how the current project selection and programming process aligns with regional TDM goals.

Medium- and long-term actions to integrate TDM into transportation project selection and programming focus on the project development process. An ongoing initiative that advances this priority is the SPC's Livability through Smart Transportation Program (SMART), established in 2014. The SMART program sets aside Urban Surface Transportation Program (STP) funding to encourage project sponsors (municipalities in the 10-County region) to plan and implement approaches that link transportation improvements with appropriate land use development strategies.

Recommended actions to integrate TDM into transportation project selection and programming include:

- Conduct an assessment of SPC TIP against TDM-supportive principles. Short-term.
- Prioritize transportation investments in regional activity centers that advance demand management goals. Medium-term.
- Program funds and select projects through the lens of TDM to optimize the transportation system where feasible. Use federal and state transportation funding sources beyond those that are specifically targeted to TDM like CMAQ/ TAP in order to incorporate TDM elements. Long-term.

Evaluate mode shift during the planning phase of major corridor (re)construction projects to address demand management opportunities underlying issues of safety, deficient geometry, and level of service (LOS). Long-term.

2. Performance Measurement

Performance measurement of TDM is critical for the SPC to track the implementation and effectiveness of actions toward meeting regional goals. The Performance Measurement Memorandum recommends a set of performance measures that are summarized in Table 1 in relation to each of the TDM Strategic Action Plan goals as well as the implementation objective to integrate TDM into planning and project development. It is important to recognize that while many of these measures can be used at the regional scale, many of the measures are also targeted for use at a subarea, corridor, or localized scale, and can be used in relation to specific program activities (for instance, to assess the benefits of a targeted marketing campaign along a specific corridor).

2.1 Performance Data Sources and **Analysis Approaches**

Performance data may reflect direct observations (e.g., counts of travelers). In other cases, particularly in order to assess the impacts of TDM strategies on outcomes, surveys may be needed to understand shifts in behavior or travel patterns. Data availability is essential to on-going performance measurement, though can be costly to obtain and manage. Therefore, the SPC should minimize the number of surveys or additional data needed for TDM performance measurement. Additionally, the SPC should leverage existing data sources to assess performance impacts at varying scales, including local street networks, corridors, and regionally. Recommended data sources include:

- Data available through the CommuteInfo platform
- The SPC's Streetlight Insight subscription
- Data on travel time and speed from vehicle probe
- Federal and State data sources



2.2 Recommended Performance Measures

Recommended performance measures were developed through consideration of best practices, available data sources, and existing performance measures identified in the SPC's transportation planning and programming documents. Performance measures generally address a typology of:



Awareness (e.g., awareness of travel options, travel information);



Activities (e.g., participation in a vanpool program, number of ride matches);



Outputs (e.g., mode shifts, increases in average vehicle occupancy); and



Outcomes (e.g., reduced vehicle miles traveled, reduced travel time, reduced emissions, cost savings).



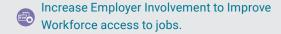
Awareness

Awareness of travel options, CommuteInfo, and TMAs: Due to the dominance of digital media over other channels, public awareness of travel options and the CommuteInfo program would be best measured through web traffic analytics and social media engagements. Potential measures include:

- Unique visitors to CommuteInfo.org website
- Unique visitors to TMA websites
- Engagements on social media

General public awareness and employer awareness could also be assessed through a regional survey using a measure such as the "share of population that has heard messages about commute options."

Goals Addressed:







Number of employers offering commuter benefits:

While there is no regional data source on commuter benefits offered by employers, the regional TDM partners can contribute to a dataset through employer engagement efforts. CommuteInfo outreach staff and partners of CommuteInfo, including TMAs, could track information on commuter benefits offered by employers through a Customer Relationship Management (CRM) system. Alternatively, TDM stakeholders could distribute an employer survey about commuter benefits on biannual basis.

Goals Addressed:



Increase Employer Involvement to Improve Workforce Access to Jobs.

Travelers served by CommuteInfo and TMAs:

This includes Commute Options Reports submitted and registrants for Emergency Ride Home through the CommuteInfo program, as well as number of commuters supported by TMA member organizations with TDM services, amenities, or benefits.

Goals Addressed:



Enhance the Ease of Use, Connectivity, and **Effectiveness of Transit and Shared Mobility** Options as well as Bicycling and Walking.



Increase Employer Involvement to Improve Workforce access to Jobs.



Increase Awareness of Travel Options and Services.



Number of vanpools operating: The CommuteInfo program already tracks the number of vanpools operating in the region.

Goals Addressed:



Enhance the Ease of Use, Connectivity, and **Effectiveness of Transit and Shared Mobility** Options as well as Bicycling and Walking.



Increase Employer Involvement to Improve Workforce access to Jobs.

Percentage of regional bus routes with real-time tracking: Bus services can provide this information; in addition, supplemental measures like the number of bus riders accessing real-time travel information can be tracked.

Goals Addressed:



Enhance the Ease of Use, Connectivity, and **Effectiveness of Transit and Shared Mobility** Options as well as Bicycling and Walking.



Increase Awareness of Travel Options and Services.

Special events and work zone management:

Initiatives to manage demand during planned special events as well as work zone efforts, such as transit promotions, shuttles, or water taxis, can be tracked by the estimated share of total attendance to which special travel or access options were utilized, or based on the number of travelers utilizing these services. Timestamped traffic data from Streetlight Insight and other vehicle probe sources could be used to evaluate transportation system impacts of special events and work zones.

Goals Addressed:



Enhance the Ease of Use, Connectivity, and **Effectiveness of Transit and Shared Mobility** Options as well as Bicycling and Walking.



Increase Awareness of Travel Options and Services.



Target Opportunities Beyond Work Trips and to Address Non-Recurring Sources of Delay.





Transit ridership (system-level or route-based):

The SPC's annual Regional Transit Profile compiles metrics for each transit agency in the SPC region. Additional measures are available through the National Transit Database.

- Average annual weekday ridership.
- Annual ridership
- Total passengers

Goals Addressed:

- Enhance the Ease of Use, Connectivity, and **Effectiveness of Transit and Shared Mobility** Options as well as Bicycling and Walking.
- Increase Employer Involvement to Improve Workforce access to Jobs.
- Increase Awareness of Travel Options and Services.
- Promote Location-Efficient Development and Design.

Non-single occupant vehicle (non-SOV) work mode share: This measure is a federal requirement for Systems Performance Measurement and can be obtained through the American Community Survey (ACS) on an annual basis. Streetlight Insight data on trips by mode (including transit, biking, and walking) can validate the non-SOV mode share for both work and non-work trips and can be used for sub-regional and corridor analysis.

- Enhance the Ease of Use, Connectivity, and **Effectiveness of Transit and Shared Mobility** Options as well as Bicycling and Walking.
- Increase Employer Involvement to Improve Workforce access to Jobs.
- Increase Awareness of Travel Options and Services.
- Promote Location-Efficient Development and Design.



Mode share for non-work trips: Since work trips account for only 25% of travel in the SPC region, it is valuable to measure mode share for personal trips beyond commuting. Data on non-work trips can be obtained from Streetlight Insight. The National Household Travel Survey (NHTS), conducted every five to seven years, provides mode share data on non-work trips, however the sample size is generally not sufficient for regional analysis without the NHTS Add-on Program. This program combines the NHTS random national samples with additional samples collected in the Add-on area (such as an MPO service area) for analysis.

Goals Addressed:

- Enhance the Ease of Use, Connectivity, and **Effectiveness of Transit and Shared Mobility** Options as well as Bicycling and Walking.
- Increase Awareness of Travel Options and Services.
- Promote Location-Efficient Development and Design.
- Target Opportunities Beyond Work Trips and to Address Non-Recurring Sources of Delay.

Park & ride lot utilization: Utilization of park & ride lots across the region reflect levels of carpooling and transit use. Data can be obtained through counts on a quarterly basis at each lot.

Goals Addressed:

- Enhance the Ease of Use, Connectivity, and Effectiveness of Transit and Shared Mobility Options as well as Bicycling and Walking.
- Increase Employer Involvement to Improve Workforce access to Jobs.
- Increase Awareness of Travel Options and Services.

Number of jobs within ½ mile of regional transit routes: This measure reflects changes in both transit service and land use patterns. Data are available through the AllTransitTM Metrics tool, an initiative of the Center for Neighborhood Technology.9 Data are available at numerous geographic scales, including Census block and tract, city, county, metro area, and MPO service area. Data is sourced from the General Transit Feed

Goals Addressed:

Enhance the Ease of Use, Connectivity, and **Effectiveness of Transit and Shared Mobility** Options as well as Bicycling and Walkin

Specification (GTFS) as well as the Longitudinal

Employer-Household Dynamics (LEHD) dataset.

Promote Location-Efficient Development and Design.

Number of households within 1/2 mile of regional transit routes: This measure reflects changes in both transit service and land use patterns. Data are available through the AllTransit™ Metrics tool, an initiative of the Center for Neighborhood Technology.¹⁰ Data are available at numerous geographic scales, including Census block and tract, city, county, metro area, and MPO service area. Data is sourced from the General Transit Feed Specification (GTFS) as well as the Longitudinal Employer-Household Dynamics (LEHD) dataset.

- Enhance the Ease of Use, Connectivity, and **Effectiveness of Transit and Shared Mobility** Options as well as Bicycling and Walkin
- Promote Location-Efficient Development and Design.

Available at https://alltransit.cnt.org/metrics/

Available at https://alltransit.cnt.org/metrics/





Vehicle miles traveled (VMT) daily per capita (regional or sub-regional scale) or VMT reduced (program evaluation): VMT per capita is a valuable measure of performance because it is understandable and reflects the outcome of TDM efforts targeted toward encouraging travel options; when divided by population, the measure is standardized in a way that enables tracking over time as population levels change. For TDM program evaluation, VMT reduction can be estimated and is a useful measure to assess the effectiveness of specific strategies, such as marketing promotions, incentives, and new services. VMT data are available through the User Delay Cost Analysis from the National Performance Management Research Data Set (NPMRDS), though it is limited in coverage. These data can be obtained at the region, county, or corridor levels within the NPRMDS by making the appropriate selection. Alternatively, the SPC can use travel surveys and results from the regional Travel Demand Model to estimate VMT at multiple levels. VMT reductions can be calculated for specific activities based on travel behavior and factors such as average trip lengths and average vehicle occupancies.

Goals Addressed:



- Increase Employer Involvement to Improve Workforce access to Jobs.
- Increase Awareness of Travel Options and Services.
- Promote Location-Efficient Development and Design.
- Target Opportunities Beyond Work Trips and to Address Non-Recurring Sources of Delay.

Cost savings (program evaluation): VMT reduction can be translated into cost savings. Existing research collected in the Trip Reduction Impacts of Mobility Management Strategies (TRIMMS) Model monetizes VMT in terms of direct and societal costs such as road maintenance, noise, fuel, emissions, fatalities and injuries, as well as delay.11

- Enhance the Ease of Use, Connectivity, and **Effectiveness of Transit and Shared Mobility** Options as well as Bicycling and Walking.
- Increase Employer Involvement to Improve Workforce access to Jobs.
- Increase Awareness of Travel Options and Services.
- Promote Location-Efficient Development and Design.
- Target Opportunities Beyond Work Trips and to Address Non-Recurring Sources of Delay.

¹¹ Retrieved from http://trimms.com/



Emissions reduced (program evaluation):

VMT reduction can be translated into emissions reductions by applying emissions factors from the Motor Vehicle Emissions Simulator (MOVES) model used as part of regional emissions analysis. It is important to note that the level of sophistication of analysis can vary, from simply multiplying VMT reduced by an emissions factor, to conducting more complex analyses accounting for changes in vehicle speeds and travel conditions. Emissions can be calculated with respect to criteria pollutants, VOC, NOX, PM2.5, PM10, and CO, as well as greenhouse gas emissions. Other simplified tools that can be used also include the TRIMMS Model and the Environmental Protection Agency's Local Greenhouse Gas Inventory Tool.12

Goals Addressed:

- Enhance the Ease of Use, Connectivity, and **Effectiveness of Transit and Shared Mobility** Options as well as Bicycling and Walking.
- Increase Employer Involvement to Improve Workforce access to Jobs.
- Increase Awareness of Travel Options and Services.
- Promote Location-Efficient Development and Design.
- Target Opportunities Beyond Work Trips and to Address Non-Recurring Sources of Delay.

Cost effectiveness (program evaluation): Cost effectiveness compares the cost of implementing TDM strategies with total impacts, for example, the cost per VMT reduced. Tools exist to go beyond cost effectiveness and monetize the value of TDM outcomes (such as VMT reductions) to estimate return on investment (ROI). FHWA's TDM ROI Calculator.¹³ is a tool that monetizes the direct and social benefits of existing TDM strategies at the regional and sub-regional level. The calculator can analyze a single TDM service or bundle of TDM services together, and can be applied to the entire region, activity center, county, local jurisdiction, or highway corridor. While this tool is the most comprehensive available for calculating ROI on TDM, it does not account for several significant TDM-related costs and benefits, including costs savings from parking or vehicle ownership, improved mobility for those who do not drive, and health benefits. For this reason, it is recommended that the SPC use cost effectiveness rather than ROI.

- Enhance the Ease of Use, Connectivity, and **Effectiveness of Transit and Shared Mobility** Options as well as Bicycling and Walking.
- Increase Employer Involvement to Improve Workforce access to Jobs.
- Increase Awareness of Travel Options and Services.
- Promote Location-Efficient Development and Design.
- Target Opportunities Beyond Work Trips and to Address Non-Recurring Sources of Delay.

¹² Available at https://www.epa.gov/statelocalenergy/local-greenhouse-gas-inventory-tool

¹³ Available at https://mobilitylab.org/calculators/download-tdm-roi-calculator/



2.3 Performance Management

Implementation of effective performance management requires accountability for 1) tracking and updating measures every two years, 2) sharing performance with stakeholders and the general public, and 3) linking observed changes in performance with planning and programming of TDM activities. To ensure that performance measurement provides meaningful insight on the impacts of TDM activities over time, SPC staff should be assigned responsibility for tracking key performance measures, most of which can be tracked on an annual or biennial basis. The TDM Committee should advise on the selection of performance measures. These measures can evolve if needed, but they demonstrate progress most effectively when kept consistent across review cycles. The TDM Committee should provide guidance in reviewing the results, advising on communication, and assessing implications in terms of future program and funding priorities. Finally, the TDM Committee should ensure that reports on TDM performance are shared with the SPC Board and key measures such as VMT per capita are integrated with SPC's overall performance management framework to inform long-range planning and project programming.

Table 1: Summary of Recommended TDM Performance Measures for SPC Regional TDM Strategic Action Plan

REGIONAL TDM STRATEGIC ACTION PLAN GOALS

Performance Measure	Federal Require- ment	Regional Ops Plan	Enhance the Ease, Connectivity, and Effective- ness of Travel Options	Increase Employer Involvement	Increase Aware- ness of Travel Options	Location- Efficient Development	Target Opportunities Beyond Commute / Non-recurring Delay	Integrate TDM into Planning & Projects
Awareness of travel options/ CommuteInfo				•	•			
Number of employers with commuter benefits				•				
Travelers served by CommuteInfo			•	•	•			
Number of vanpools operating regionwide			•	•				
% of regional bus routes with real-time tracking		•	•		•			
Special events management							•	
Transit ridership (Route-based or system)		•	•	•	•	•		
Non-SOV mode share for work trips	•		•	•	•	•		
Non-SOV mode share for non-work trips			•		•	•	•	
Park & ride lot utilization			•	•	•			
Number of jobs within ½ mile of regional transit routes			•			•		
Number of households within ½ mile of regional transit routes			•			•		
Vehicle miles traveled (VMT) per capita / VMT reduced			•	•	•	•	•	•
Cost savings			•	•	•	•	•	•
Emissions reduction*	•		•	•	•	•	•	•
Cost effectiveness			•	•	•	•	•	•

^{*}Note that the Federal emissions reduction measure addresses CMAQ projects generally.





Regional Transportation Demand Management (TDM) Strategic Action Plan 2023